# STORMWATER BASIN AREA **INVESTIGATION REPORT**

PROPOSED INDUSTRIAL PARK Old Mill Road and Hemion Road (CR 93) Section 55.22, Block 1, Lot 1; Village of Suffern Rockland County, New York

Prepared for:

TREETOP DEVELOPMENT, LLC 500 Frank W Burr Boulevard # 47 Teaneck, NJ 07666

Prepared by:



245 Main Street, Suite 110 Chester, New Jersey 07930

**Principal** NY PE License No. 99342

**Principal** 

Project No.: 2803-99-005E January 7, 2022

Updated: December 9, 2022

## STORMWATER BASIN AREA INVESTIGATION REPORT

## **Proposed Industrial Park**

## Old Mill Road and Hemion Road (CR 93) Section 55.22, Block 1, Lot 1; Village of Suffern Rockland County, New York

1.0	PROJECT DESCRIPTION	1
2.0	SCOPE OF SERVICES	1
3.0	UNITED STATES DEPARTMENT OF AGRICULTURE (USDA) SOIL SURVEY	2
4.0	RESULTS	3
4.1	Subsurface Soil Profile	3
4.2	Seasonal High Groundwater and Permeability	3

## **APPENDICES**

Test Location Plan Records of Subsurface Exploration NRCS - USDA Custom Soil Resource Report for Rockland County, New York Infiltration Test Results

### 1.0 PROJECT DESCRIPTION

Dynamic Earth, LLC (Dynamic Earth) has completed a subsurface investigation for the proposed stormwater management facilities located at Old Mill Road and Hemion Road (CR93) in the Village of Suffern, Rockland County, New York. The subject site is further identified as Section 55.22, Block 1, Lot 1. The subject site is shown on the *Test Location Plan* included in the Appendix of this report.

At the time of our investigation, the site was developed with an existing industrial building (former Novartis Pharmaceuticals facility) with associated pavement, utilities, landscaped areas, and wooded areas. Based on a December 17, 2021 *Overall Site Plan* prepared by Dynamic Engineering Consultants, PC (Dynamic), the proposed overall site redevelopment will include demolition of the existing structures and construction of three warehouse buildings with associated new pavements, utilities, and landscaping. Conceptual site grading plans were not finalized at the time of this report; however, we preliminarily anticipate earth fills will be required to achieve proposed grades throughout the majority of the site; and earth cuts will likely be required within the eastern and southern portions of the site.

Topographic information was provided on an August 16, 2021 *ALTA/NSPS Land Title Survey* prepared by Dynamic Survey, LLC. Existing site elevations range between approximately 365 feet within the southern portion of the site and 300 feet within the northern portion of the site. Elevations provided in this report are referenced to the 1988 North American Vertical Datum (NAVD88), unless otherwise noted.

The subject site is bound to the north by Old Mill Road and New York State Thruway Route I-87; to the east by Hemion Road; to the south by a wooded area with Lafayette Avenue beyond; and to the west by a wooded area, with Union Hill Quarry beyond.

Dynamic Earth previously completed a subsurface investigation at the site and the results were provided in a September 1, 2020 *Report of Preliminary Geotechnical Investigation*.

## 2.0 SCOPE OF SERVICES

Dynamic Earth's scope of services pertaining to this report included evaluating the subsurface conditions at soil profile pit locations to estimate the apparent seasonal high groundwater level and performing in-situ infiltration testing at corresponding soil profile pit locations. Twenty-nine soil profile pits (identified as SPP-101 through SPP-129) were excavated at the site using a rubber-tire backhoe; and 29 infiltration tests (identified as IT-1 through IT-29) were performed at corresponding offset soil profile pit locations. Test locations were located within the area of

potential stormwater management facilities and were backfilled to the surface with excavated soils at completion. The test locations are shown on the attached *Test Location Plan* in the Appendix of this report.

The soils encountered within the area of the proposed/anticipated stormwater management areas were classified using the United States Department of Agriculture (USDA) Classification System. Observations were made for groundwater and/or soil mottling and mineral deposits potentially indicative of zones of saturation or seasonal high groundwater.

In-situ infiltration testing was performed at soil profile pit locations in general accordance with the January *New York State Stormwater Management Design Manual 2015 – Appendix D: Infiltration Testing.* Detailed results of the infiltration testing are included herein.

## 3.0 UNITED STATES DEPARTMENT OF AGRICULTURE (USDA) SOIL SURVEY

Based on a review of the United States Department of Agriculture – Natural Resources Conservation Services (USDA-NRCS) soil survey, the following soil resources are mapped within the area of the proposed site improvements and are described below:

**Holyoke-Rock outcrop complex, hilly (HoD):** This soil series is mapped underlying the northwestern portion of the subject site. The typical soil profile (as detailed in the survey) consists of slightly decomposed plant material to a depth of two inches; silt loam to a depth of 18 inches; underlain by unweathered bedrock to a depth of 28 inches below the ground surface. The depth to the water table is reported to be more than 80 inches below the natural ground surface (limit of report).

Wethersfield gravelly silt loam, 15 to 25 percent slopes (WeD): This soil series is mapped underlying a relatively small area within the southeastern portion of the site. The typical soil profile (as detailed in the survey) consists of gravelly silt loam to a depth of 13 inches; gravelly loam to a depth of 22 inches; underlain by gravelly fine sandy loam to a depth of 60 inches below the natural ground surface. The depth to the water table is reported to be about 18 to 30 inches below the natural ground surface.

Wethersfield gravelly silt loam, 3 to 8 percent slopes (WeB): This soil series is mapped underlying the southern portion of the site. The typical soil profile is generally similar to WeD, as detailed above.

**Urban Land (Ux):** This soil series is mapped underlying the northern/central portions of the site. The subsurface profile is not detailed in the survey.

**Udorthents, Smoothed (Us):** Urban Land is mapped underlying the central/southern portions of

the site. The typical soil profile (as detailed in the survey) consists of channery loam to a depth of 20 inches; underlain by very gravelly loam to a depth of 70 inches below the natural ground surface. The depth to the water table is reported to be about 36 to 72 inches below the natural ground surface (limit of report).

**Pits, gravel (Pt):** This soil series is mapped underlying a relatively small area within the western portion of the site. The typical soil profile (as detailed in the survey) consists of very gravelly sand to a depth of 6 inches; underlain by very gravelly coarse sand to a depth of 60 inches below the natural ground surface. The depth to the water table is not reported in the survey.

**Water (W):** Water is mapped underlying a relatively small area within the central/southeastern portion of the site (within the area of the existing wet pond).

### 4.0 RESULTS

### 4.1 Subsurface Soil Profile

The soil profile pits were performed within accessible areas of the site and encountered approximately eight to 16 inches of topsoil at the surface. Beneath the surface cover, existing fill material was occasionally encountered that consisted of loamy sand with variable amounts of debris (brick). The existing fill material was encountered to depths ranging between approximately 2.2 feet and 4.5 feet below the ground surface; corresponding to elevations ranging between 308.3 feet and 301.5 feet. Beneath the existing fill material (where encountered), natural glacial deposits were encountered that generally consisted of sand, loamy sand, sandy loam, loam, and silty clay loam with variable amounts of gravel and cobbles. The natural glacial deposits were encountered to termination/refusal depths typically ranging up to approximately three feet to 15 feet below the ground surface; corresponding to elevations ranging between 314.2 feet and 292.0 feet.

## 4.2 Seasonal High Groundwater and Infiltration

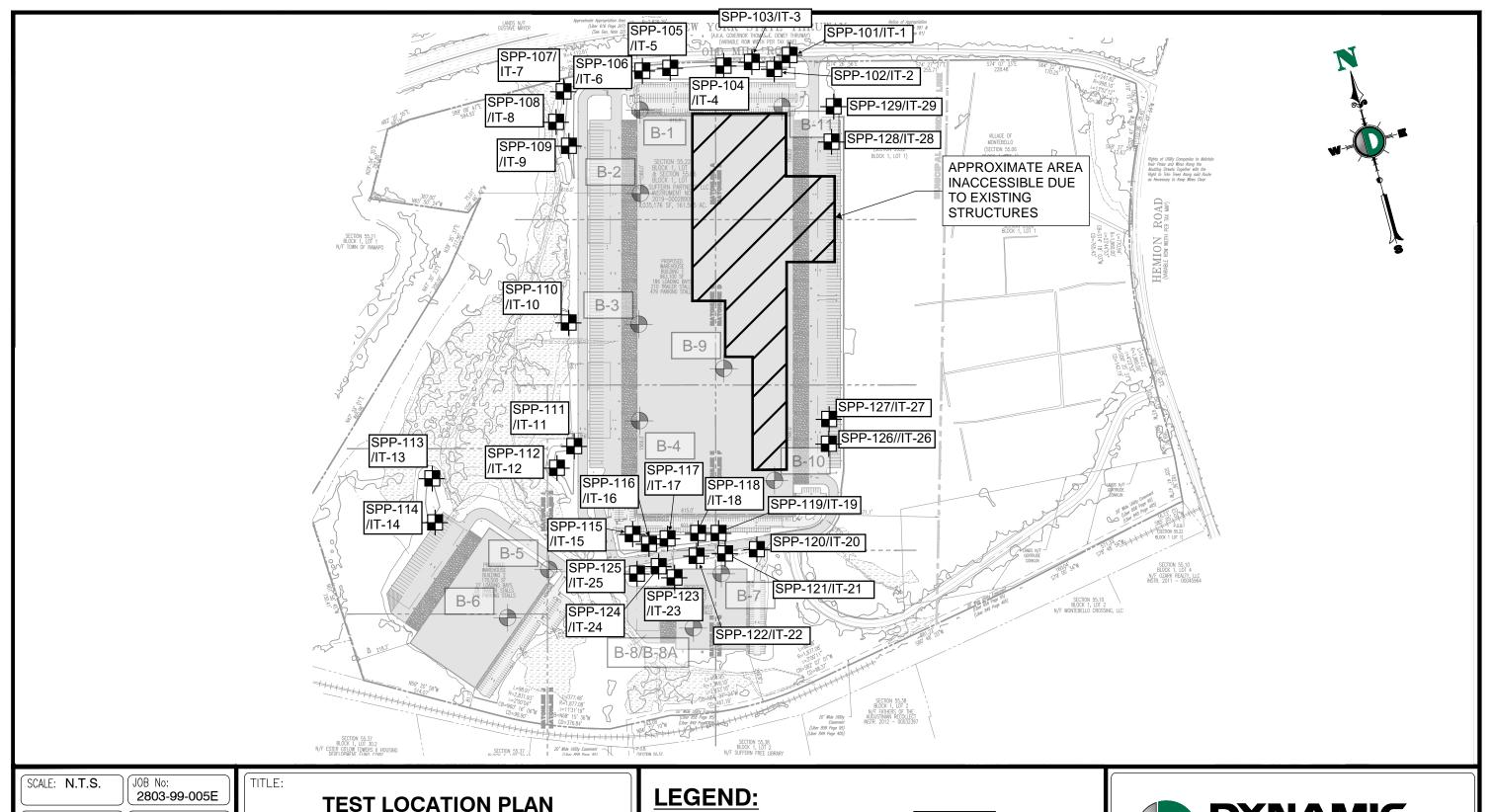
Indicators of seasonal high groundwater (i.e. soil mottling) were observed within the soil profile pit at depths ranging between approximately one foot and 5.4 feet below the ground surface; corresponding to elevations ranging between 309.0 feet and 299.7 feet. Groundwater was encountered within the soil profile pits at depths ranging between approximately 0.5 feet and 8.6 feet below the ground surface; corresponding to elevations ranging between 308.5 feet and 297.0 feet. Groundwater was encountered as part of our previous preliminary geotechnical investigation at depths ranging between approximately six feet and 20.0 feet below the ground surface.

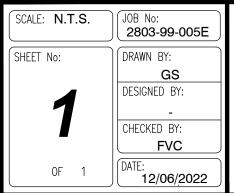
A summary of the soil mottling, groundwater levels, and infiltration test results is presented in the table below. A summary of the seasonal high groundwater levels and infiltration test results is presented in the following table:

	MOTTLING	G, GROUN	DWATER A	ND INFIL	TRATION SU	J <b>MMARY</b>	
Location	Approximate Surface	Мо	ttling	Grou	ndwater	Infiltra	ntion Testing
Location	Elevation	Depth (Feet)	Elevation (Feet)	Depth (Feet)	Elevation (Feet)	Depth (inches)	Rate (inches/hour)
SPP-101	310.0	5.0	305.0	7.5	302.5	48	24.0
SPP-102	308.0	2.2	305.8	6.7	301.3	31	24.0
SPP-103	306.0	4.5	301.5	5.9	300.1	36	24.0
SPP-104	307.0	5.4	301.6	8.6	298.4	36	12.0
SPP-105	307.0	3.7	303.3	6.8	300.2	50	12.0
SPP-106	306.0	3.3	302.7	6.8	299.2	42	18.0
SPP-107	304.0	3.7	300.3	4.3	299.7	10	8.0
SPP-108	302.0	$NE^1$		4.6	297.4	24	5.0
SPP-109	302.5	2.8	299.7	5.0	297.5	24	8.0
SPP-110	303.0	2.8	300.2	5.0	298.0	19	4.0
SPP-111	305.0	1.3	303.7	4.0	301.0	18	5.0
SPP-112	306.5	1.0	305.5	4.4	302.1	12	5.0
SPP-113	302.0	$NE^1$		5.0	297.0	36	15.0
SPP-114	304.5	$NE^1$		6.3	298.2	36	18.0
SPP-115	308.0	$NE^1$		7.0	301.0	36	15.0
SPP-116	310.0	2.1	307.9	5.8	304.2	24	19.0
SPP-117	310.0	$NE^1$		7.0	303.0	36	5.0
SPP-118	312.0	$NE^1$		8.0	304.0	36	24.0
SPP-119	309.0	$NE^1$		0.5	308.5	12	5.0
SPP-120	313.0	$NE^1$		6.0	307.0	36	10.0
SPP-121	311.0	4.0	307.0	8.3	302.7	36	15.0
SPP-122	310.0	$NE^1$		7.3	302.7	36	19.0
SPP-123	311.0	3.3	307.7	6.4	304.6	30	15.0
SPP-124	307.0	$NE^1$		7.1	299.9	48	12.0
SPP-125	307.0	$NE^1$		6.0	301.0	30	11.0
SPP-126	317.0	$NE^1$		NE		36	24.0
SPP-127	315.0	$NE^1$		NE		30	24.0
SPP-128	312.5	3.5	309.0	6.5	306.0	36	24.0
SPP-129	308.0	NE¹		NE		36	24.0

<sup>&</sup>lt;sup>1</sup> Since mottling was not encountered, the depth to the seasonal high groundwater can be estimated based on the published soil series and/or through direct readings during the wet season.





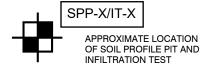


PROJECT: TREETOP DEVELOPMENT, LLC **Proposed Industrial Park** 

Old Mill Road and Hemion Road (CR 93) Section 55.22 Block 1, Lot 1; Village of Suffern Rockland County, New York

DEC Client Code: 2803 Rev. # 0





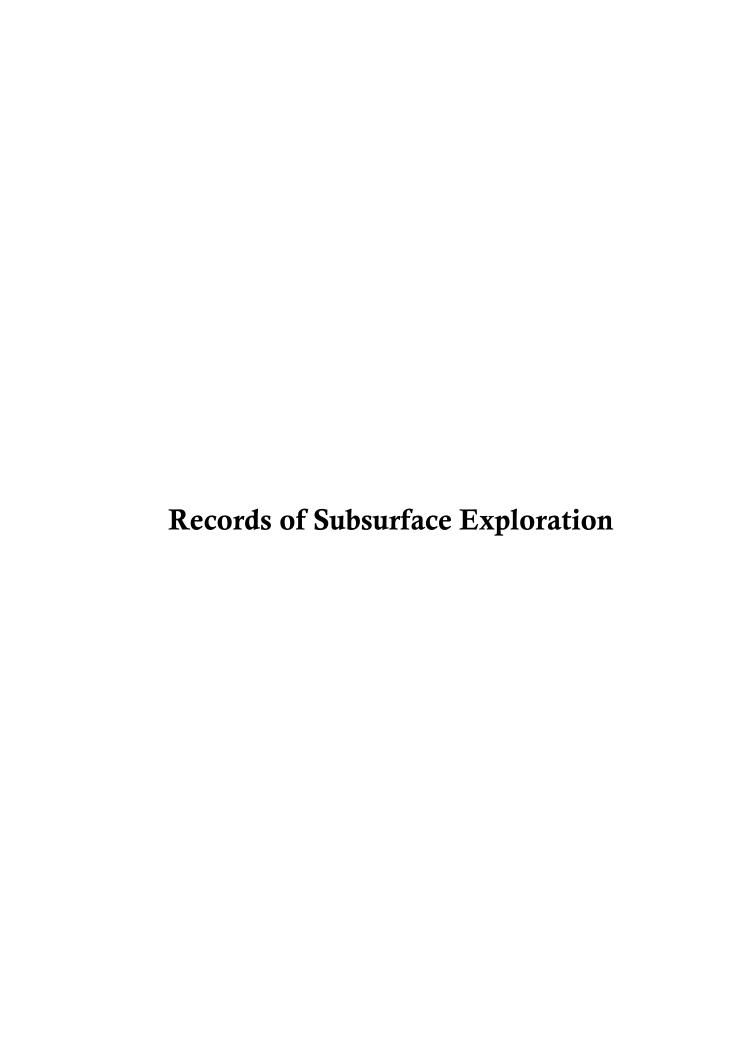
- NOTES:

  1 THIS PLAN IS NOT FOR CONSTRUCTION AND WAS PREPARED TO ILLUSTRATE TEST

  1 THIS PLAN IS NOT FOR CONSTRUCTION AND WAS PREPARED TO ILLUSTRATE TEST. LOCATIONS ONLY AND MAY NOT REFLECT THE MOST CURRENT REVISION OF THE
- THIS PLAN HAS BEEN PREPARED BASED ON A DECEMBER 17, 2021 OVERALL SITE PLAN PREPARED BY DYNAMIC ENGINEERING CONSULTANTS, PC.



245 Main Street - Suite 110 Chester, NJ 07930 T: 908.879.7095 - F: 908.879.0222 www.dynamic-earth.com





Soil Profile Pit: SPP-101

Page <u>1</u> of <u>1</u>

	Proposed Industrial												2803-99-005E												
		lemion Road, Vi	llage of Suffern, Rock	land County NY									Treetop Development	, LLC	_										
Surface Elev		310.0	Date Started:				0/19/21		Groundy	water Data			Depth			El.					Groundw	ater Comn	ments		
Termination		10.0	Date Completed:				0/19/21						(ft)			(ft)									
Proposed Lo Excavation	cation:	SWM		Logged by:			Scardigno		Seepage		1		NE 7.5			302.5			4						
/ Test	Visual Observation			Contractor:			operty Managem		Groundwater		-								Light gray (10 YR	7/1) mottling 60"	- 90"				
Method:				Rig Type:		JD 310	SG Backhoe		Mottling				5.0			305.0									
DEPTH (IN)	COLOR	8011	TEXTURE		COARSE FRA	CMENTS (V)			STRUCTURE		WATER		CONSISTENCY		BOUI	NDARY	ROOT	TS.		MOTTLING			SAMPLIN	3	LAB RESULTS
DEF III (III)	OGEGIN	3012	TEXTORE		COARSETRA	-Completed (%)		Shape	Grade	Size	CONTENT	Resistance to Rupture	Stickiness	Plasticity	Distinctness	Topography	11.001		Quantity	Size	Contrast	Туре	Depth (in)	No.	LAB RESULTS
				GRAVEL	COBBLES	STONES	BOULDERS																		
0-12	Very Dark Brown (10YR 2/2)		LOAM	0	0	0	0	SUBANGULAR BLOCKY	WEAK	FINE	MOIST	FRIABLE	NONSTICKY	NONPLASTIC	CLEAR <2.5"	SMOOTH	FEW (5% MAX)	FINE	NONE			BAG	6	S-1	
				GRAVEL	COBBLES	STONES	BOULDERS																		
12-60	Dark Yellowish Brown (10YR 3/4)		LOAMY SAND	0	0	0	0	SUBANGULAR BLOCKY	WEAK	FINE	MOIST	FRIABLE	NONSTICKY	NONPLASTIC	CLEAR <2.5"	SMOOTH	NONE		NONE			BAG	26	S-2	IT-1 = 24.0 IPH
				GRAVEL	COBBLES	STONES	BOULDERS		STRUCT	URELESS															
60-90	Very Dark Grayish Brown (10YR 3/2)	GRAVELLY	SAND	15	0	0	0	SINGLE GRAIN			MOIST	LOOSE	NONSTICKY	NONPLASTIC	CLEAR <2.5"	SMOOTH	NONE		FEW 2%	FINE <5MM	FAINT	BAG	48	S-3	
				GRAVEL	COBBLES	STONES	BOULDERS		STRUCT	URELESS															
90-120	Dark Brown (10YR 3/3)	GRAVELLY	SAND	15	0	0	0	SINGLE GRAIN			WET	LOOSE	NONSTICKY	NONPLASTIC			NONE		NONE			BAG	100	S-4	
				1	!	!	1				1	1				<u> </u>		İ		ļ	!				

Additional Remarks: Topsoil encountered between 0 and 12 inches. Fill encountered between 12 and 40 inches. Refusal due to wet cave-in at approximately 10 feet below the ground surface



Soil Profile Pit: <u>SPP-102</u>

Page <u>1</u> of <u>1</u>

Project: Proposed Industrial Park
Location: Old Mill Road and Hemion Road, Village of Suffern, Rockland County NY
Surface Elevation (tt): 308.0 Date Started: Project No.: 2803-99-005E Client: Treetop Development, LLC 10/19/21 Date Started: Date Completed: Groundwater Data Groundwater Comments Termination Depth (ft): Proposed Location: Excavation / Test Visual C Method: Logged by: Neighbors Property Management Light gray (10 YR 7/1) mottling 26" - 80" Visual Observation JD 310 SG Backhoe 2.2 305.8 Rig Type: Mottling STRUCTURE WATER CONTENT COLOR ROOTS LAB RESULTS DEPTH (IN) SOIL TEXTURE COARSE FRAGMENTS (%) Depth (in) Resistance to Rupture Grade Size Stickiness Distinctness Topography Quantity Size Type GRAVEL COBBLES STONES BOULDERS Very Dark Brown (10YR 2/2) 0-12 LOAM MOIST FRIABLE NONSTICKY NONPLASTIC CLEAR <2.5" FEW (5% MAX) FINE NONE BAG SUBANGULAR BLOCKY WEAK FINE GRAVEL COBBLES STONES BOULDERS 12-26 MOIST FRIABLE NONSTICKY NONPLASTIC CLEAR <2.5" SMOOTH NONE NONE BAG 20 S-2 SUBANGULAR BLOCKY WEAK FINE STRUCTURELESS COBBLES STONES GRAVEL BOULDERS 40 S-3 26-68 GRAVELLY MOIST LOOSE NONSTICKY NONPLASTIC CLEAR <2.5" SMOOTH NONE FEW 2% FAINT BAG IT-2 = 24.0 IPH 15 0 SINGLE GRAIN GRAVEL COBBLES STONES BOULDERS STRUCTURELESS 68-80 GRAVELLY MOIST LOOSE NONSTICKY NONPLASTIC CLEAR <2.5" SMOOTH NONE FEW 2% FAINT BAG 70 S-4 (10YR 3/4) 15 SINGLE GRAIN GRAVEL COBBLES STONES BOULDERS STRUCTURELESS Dark Yellowish 100 S-5 NONSTICKY NONPLASTIC BAG 80-110 GRAVELLY SAND WET LOOSE NONE NONE (10YR 3/4) SINGLE GRAIN

Additional Remarks: Topsoil encountered between 0 and 12 inches. Fill encountered between 12 and 26 inches. Refusal due to wet cave-in at approximately 9.2 feet below the ground surface



Soil Profile Pit: SPP-103

Page <u>1</u> of <u>1</u>

Project:	Proposed Industrial	Park										Project No.:	2803-99-005E											
Location: Surface Ele		Hemion Road, Vil 306.0	lage of Suffern, Rocki Date Started:	and County NY		1	0/19/21						Treetop Developmen	t, LLC		El.			1					
Termination		9.2	Date Started: Date Completed:				0/19/21		Groundw	ater Data			Depth (ft)			E1.					Groundy	vater Com	ments	
Proposed L Excavation		SWM	Date Completed.	Logged by:	:		Scardigno		Seepage				5.9			300.1								-
				Contractor:		Neighbors Pr	operty Managem		Groundwater				5.9			300.1			Light gray (10 YR	7/1) mottling 54"	- 71*			
/ Test Method:	Visual Observation			Rig Type:		JD 310	SG Backhoe		Mottling				4.5			301.5			] " " ,	, ,				
			1	rug i ypc.					STRUCTURE		WATER		CONSISTENCY		BOU	NDARY				MOTTLING			SAMPLIN	
DEPTH (IN)	COLOR	SOIL	TEXTURE		COARSE FRA	AGMENTS (%)		Shape	Grade	Size	CONTENT	Resistance to Rupture	Stickiness	Plasticity	Distinctness	Topography	ROOT	rs	Quantity	Size	Contrast	Туре	Depth (in)	No.
				GRAVEL	COBBLES	STONES	BOULDERS	· '		Į.		Kupture						ļ					(in)	
0-12	Very Dark Brown (10YR 2/2)		LOAM	0	0	0	0	SUBANGULAR BLOCKY	WEAK	FINE	MOIST	FRIABLE	NONSTICKY	NONPLASTIC	CLEAR <2.5"	SMOOTH	FEW (5% MAX)	FINE	NONE			BAG	6	S-1
				GRAVEL	COBBLES	STONES	BOULDERS																	
12-24	Dark Yellowish Brown (10YR 3/4)		LOAMY SAND	0	0	0	0	SUBANGULAR BLOCKY	MODERATE	FINE	MOIST	FRIABLE	NONSTICKY	NONPLASTIC	CLEAR <2.5"	SMOOTH	NONE		NONE			BAG	16	S-2
				GRAVEL	COBBLES	STONES	BOULDERS		STRUCTU	JRELESS														
24-54	Dark Brown (10YR 3/3)	GRAVELLY	SAND	15	0	0	0	SINGLE GRAIN			MOIST	LOOSE	NONSTICKY	NONPLASTIC	CLEAR <2.5"	SMOOTH	NONE		NONE			BAG	42	S-3 IT-3 = 24.0 IPH
				GRAVEL	COBBLES	STONES	BOULDERS		STRUCTU	JRELESS														
54-71	Dark Brown (10YR 3/3)	GRAVELLY	SAND	15	0	0	0	SINGLE GRAIN			MOIST	LOOSE	NONSTICKY	NONPLASTIC	CLEAR <2.5"	SMOOTH	NONE		FEW 2%	FINE <5MM	FAINT	BAG	60	S-4
				GRAVEL	COBBLES	STONES	BOULDERS		STRUCTU	JRELESS														
71-110	Dark Brown (10YR 3/3)	GRAVELLY	SAND	15	0	0	0	SINGLE GRAIN			WET	LOOSE	NONSTICKY	NONPLASTIC			NONE		NONE			BAG	85	S-5
			-					1																
					İ																			
					1	ļ	i					1					1	<u> </u>		!	<u> </u>			

Additional Remarks: Topsoil encountered between 0 and 12 inches. Fill encountered between 12 and 54 inches consisted of debris (asphalt and brick). Refusal due to wet cave-in at approximately 9.2 feet below the ground surface



Soil Profile Pit: SPP-104

Desires F	roposed Industrial	David.										Project No.:	2803-99-005E												
			lage of Suffern, Rock	land County NY									Treetop Development	L, LLC											
Surface Eleva	tion (ft):	307.0	Date Started:				10/19/21		Ground	water Data			Depth			El.					Groundw	ater Comm	ents		
Termination D Proposed Loc		10.0 SWM	Date Completed:	Langedhoo			10/19/21 Scardigno		e				(ft) NE			(ft)									
Excavation		SVVM		Logged by: Contractor:			roperty Managem		Seepage Groundwater				8.6			298.4			Light gray (10 YR	7/1) mottling 65"	103"				
/ Test Method:	Visual Observation			Rig Type:			0 SG Backhoe		Mottling				5.4			301.6			Light gray (10 11t	771) III Oliming GO	100				
			I	rug Type.					STRUCTURE		WATER		CONSISTENCY		BOUN	IDARY				MOTTLING			SAMPLING		
DEPTH (IN)	COLOR	SOIL	TEXTURE		COARSE FRA	GMENTS (%)		Shape	Grade	Size	CONTENT	Resistance to Rupture	Stickiness	Plasticity	Distinctness	Topography	ROOT	5	Quantity	Size	Contrast	Туре	Depth (in)	No.	LAB RESULTS
				GRAVEL	COBBLES	STONES	BOULDERS																		
0-14	Dark Grayish Brown (10YR 4/2)		LOAM	0	0	0	0	SUBANGULAR BLOCKY	WEAK	FINE	MOIST	FRIABLE	NONSTICKY	NONPLASTIC	CLEAR <2.5"	SMOOTH	FEW (5% MAX)	FINE	NONE			BAG	7	S-1	
				GRAVEL	COBBLES	STONES	BOULDERS		STRUCT	URELESS															
14-65	Dark Yellowish Brown (10YR 4/4)	GRAVELLY	SAND	10	0	0	0	SINGLE GRAIN			MOIST	FRIABLE	NONSTICKY	NONPLASTIC	CLEAR <2.5"	SMOOTH	NONE		NONE			BAG	40	S-2	
				GRAVEL	COBBLES	STONES	BOULDERS		STRUCT	URELESS															
65-103	Dark Yellowish Brown (10YR 4/4)	GRAVELLY	SAND	10	0	0	0	SINGLE GRAIN			MOIST	LOOSE	NONSTICKY	NONPLASTIC	CLEAR <2.5"	SMOOTH	NONE		FEW 2%	FINE <5MM	FAINT	BAG	80	S-3	IT-4 = 12.0 IPH
				GRAVEL	COBBLES	STONES	BOULDERS		STRUCT	URELESS															
103-120	Dark Yellowish Brown (10YR 4/4)	GRAVELLY	SAND	10	0	0	0	SINGLE GRAIN			WET	LOOSE	NONSTICKY	NONPLASTIC			NONE		NONE			BAG	110	S-4	
								-																	
Additional R	emarks: Topsoil	encountered	between 0 and 14	inches. Refu	usal due to we	et cave-in a	t approximate	ely 10 feet below t	he ground su	rface.	1	1	l	1	1	<u> </u>	1	!	l .	!	!	L			



Soil Profile Pit: <u>SPP-105</u>
Page <u>1</u> of <u>1</u>

	Proposed Industrial												2803-99-005E												
			lage of Suffern, Rock	land County NY			0/19/21						Treetop Development	LLC	1										
Surface Ele Termination		307.0 9.2	Date Started: Date Completed:				0/19/21		Groundwa	ater Data			Depth (ft)			El.					Groundw	ater Comn	ments		
Proposed L Excavation		SWM	Date Completed.	Logged by:	:		Scardigno	:	Seepage				NE			-									
Excavation	Visual Observation			Contractor:			operty Managem		Groundwater				6.8			300.2			Light gray (10 YR	7/1) mottling 44"	- 82*				
Method:	Visida Observation			Rig Type:		JD 310	SG Backhoe	1	Mottling				3.7			303.3									
	COLOR				COARSE FRA				STRUCTURE		WATER		CONSISTENCY		BOUN	IDARY	ROOT			MOTTLING			SAMPLIN	3	LAB RESULTS
DEPTH (IN)	COLOR	SOIL	TEXTURE		COARSE FRA	IGMENTS (%)		Shape	Grade	Size	CONTENT	Resistance to Rupture	Stickiness	Plasticity	Distinctness	Topography	ROOT	3	Quantity	Size	Contrast	Туре	Depth (in)	No.	LAB RESULTS
				GRAVEL	COBBLES	STONES	BOULDERS											ĺ							
0-13	Very Dark Brown (10YR 2/2)		LOAM	0	0	0	0	SUBANGULAR BLOCKY	WEAK	FINE	MOIST	FRIABLE	NONSTICKY	NONPLASTIC	CLEAR <2.5"	SMOOTH	FEW (5% MAX)	FINE	NONE			BAG	6	S-1	
				GRAVEL	COBBLES	STONES	BOULDERS																		
13-24	Dark Yellowish Brown (10YR 3/4)		LOAMY SAND	0	0	0	0	SUBANGULAR BLOCKY	WEAK	FINE	MOIST	FRIABLE	NONSTICKY	NONPLASTIC	CLEAR <2.5"	SMOOTH	NONE		NONE			BAG	20	S-2	
				GRAVEL	COBBLES	STONES	BOULDERS		STRUCTU	JRELESS															
24-44	Dark Yellowish Brown (10YR 3/6)	GRAVELLY	SAND	15	0	0	0	SINGLE GRAIN			MOIST	FRIABLE	NONSTICKY	NONPLASTIC	CLEAR <2.5"	SMOOTH	NONE		NONE			BAG	36	S-3	
				GRAVEL	COBBLES	STONES	BOULDERS											į							
44-82	Gray (10YR 5/1)		LOAM	0	0	0	0	SUBANGULAR BLOCKY	MODERATE	FINE	MOIST	FRIABLE	NONSTICKY	SLIGHTLY PLASTIC	CLEAR <2.5"	SMOOTH	NONE		FEW 2%	FINE <5MM	FAINT	BAG	44	S-4	IT-5 = 12.0 IPH
				GRAVEL	COBBLES	STONES	BOULDERS		STRUCTU	JRELESS															
82-110	Dark Brown (10YR 3/3)	GRAVELLY	SAND	15	5	0	0	SINGLE GRAIN			WET	LOOSE	NONSTICKY	NONPLASTIC			NONE		NONE			BAG	107	S-5	
														1											
					ļ —													l			1				
				1	1	<u> </u>	i	1				1			1	<u> </u>		<u>i</u>		<u> </u>	<u> </u>				

Additional Remarks: Topsoil encountered between 0 and 13 inches. Refusal due to wet cave-in at approximately 9.2 feet below the ground surface.



Soil Profile Pit: <u>SPP-106</u>
Page <u>1</u> of <u>1</u>

												B 1 - 11													
	Proposed Industrial		lage of Suffern, Rockl	and County NY								Project No.: Client:	2803-99-005E Treetop Development	LIIC											
Surface Elev		306.0	Date Started:	una ocumy ivi			10/19/21		Groundwa	uter Data			Depth	, LLO		El.					Grounds	vater Comm	mante		
Termination		9.2	Date Completed:				10/19/21			nti Data			(ft) NE			(ft)					Ground	rater Comm			
Proposed Lo Excavation	cation:	SWM		Logged by: Contractor:			Scardigno roperty Managem		Seepage Groundwater				6.8			299.2			Light gray (10 YR						
/ Test	Visual Observation						) SG Backhoe	Ī					3.3			302.7			Light gray (10 YR	7/1) mottling 40"	- 80"				
Method:			1	Rig Type:					Mottling STRUCTURE				CONSISTENCY		BOU	IDARY				MOTTLING			SAMPLING	G	
DEPTH (IN)	COLOR	SOIL	TEXTURE		COARSE FRA	AGMENTS (%)					WATER	Resistance to		1			ROOT	'S		1		+ -	Depth	LAB RI	ESULTS
								Shape	Grade	Size		Rupture	Stickiness	Plasticity	Distinctness	Topography			Quantity	Size	Contrast	Type	(in)	No.	
				GRAVEL	COBBLES	STONES	BOULDERS																		
	Very Dark Brown				1	ļ —	İ																		
0-12	(10YR 2/2)		LOAM	0	0	0	0	SUBANGULAR BLOCKY	WEAK	FINE	MOIST	FRIABLE	NONSTICKY	NONPLASTIC	CLEAR <2.5"	SMOOTH	FEW (5% MAX)	FINE	NONE			BAG	6	S-1	
				GRAVEL	COBBLES	STONES	BOULDERS		STRUCTU	IRELESS															
12-28	Dark Yellowish Brown (10YR 3/4)	GRAVELLY	SAND	10	0	0	0	SINGLE GRAIN			MOIST	LOOSE	NONSTICKY	NONPLASTIC	CLEAR <2.5"	SMOOTH	NONE		NONE			BAG	20	S-2	
				GRAVEL	COBBLES	STONES	BOULDERS																		
28-32	Grayish Brown (10YR 5/2)		SANDY LOAM	0	0	0	0	SUBANGULAR BLOCKY	MODERATE	FINE	MOIST	FRIABLE	NONSTICKY	NONPLASTIC	CLEAR <2.5"	SMOOTH	NONE		NONE			BAG	30	S-3	
				GRAVEL	COBBLES	STONES	BOULDERS		STRUCTU	IPFI FSS											<u> </u>				
	Dark Yellowish			GRAVEL	COBBLES	STUNES	BOULDERS		01110010																
32-40	Brown (10YR 3/6)	GRAVELLY	SAND	15	0	0	0	SINGLE GRAIN			MOIST	LOOSE	NONSTICKY	NONPLASTIC	CLEAR <2.5"	SMOOTH	NONE		NONE			BAG	40	S-4 IT-6 = 1	18.0 IPH
				GRAVEL	COBBLES	STONES	BOULDERS																		
40-80	Gray (10YR 5/1)		LOAM	0	0	0	0	SUBANGULAR BLOCKY	MODERATE	FINE	MOIST	FRIABLE	NONSTICKY	SLIGHTLY PLASTIC	CLEAR <2.5"	SMOOTH	FEW (5% MAX)	FINE	FEW 2%	FINE <5MM	FAINT	BAG	50	S-5	
				GRAVEL	COBBLES	STONES	BOULDERS		STRUCTU	IRELESS															
80-110	Dark Yellowish Brown (10YR 3/6)	GRAVELLY	SAND	15	0	0	0	SINGLE GRAIN			WET	LOOSE	NONSTICKY	NONPLASTIC			NONE		NONE			BAG	90	S-6	
			hetween 0 and 12		<u> </u>	<u> </u>	ļ														<u> </u>				

Additional Remarks: Topsoil encountered between 0 and 12 inches. Refusal due to wet cave-in at approximately 9.2 feet below the ground surface.



Soil Profile Pit: SPP-107

roject: F	Proposed Industrial	Park										Project No.:	2803-99-005E												
		emion Road, Village		nd County NY									Treetop Development	LLC											
urface Eleva ermination D			e Started: e Completed:				10/19/21		Groundw	rater Data			Depth (ft)			El.					Groundw	ater Comm	ents		
roposed Loc		SWM	e Completed.	Logged by:		J.	Scardigno		Seepage				NE			-									
xcavation	Visual Observation			Contractor:			roperty Managem		Groundwater				4.3			299.7			Light gray (10 YR	7/1) mottling 44"	- 52*				
Method:	visual Observation			Rig Type:		JD 310	SG Backhoe		Mottling				3.7			300.3									
EPTH (IN)	COLOR	SOIL TEXT	TURE		COARSE FRA	GMENTS (%)			STRUCTURE		WATER		CONSISTENCY		BOUN	IDARY	ROOT	's		MOTTLING			SAMPLING		LAB RESULTS
(III)		OOIL TEXT	ONE		O O ALLO E I ILA	O		Shape	Grade	Size	CONTENT	Resistance to Rupture	Stickiness	Plasticity	Distinctness	Topography		_	Quantity	Size	Contrast	Туре	Depth (in)	No.	LAD KLOOL TO
				GRAVEL	COBBLES	STONES	BOULDERS																		
0-8	Very Dark Brown (10YR 2/2)		LOAM	0	0	0	0	SUBANGULAR BLOCKY	WEAK	FINE	MOIST	FRIABLE	NONSTICKY	NONPLASTIC	CLEAR <2.5"	SMOOTH	FEW (5% MAX)	FINE	NONE						
				GRAVEL	COBBLES	STONES	BOULDERS																		
8-22	/ery Dark Grayish Brown (10YR 3/2)	1	LOAMY SAND	10	0	0	0	SUBANGULAR BLOCKY	WEAK	FINE	MOIST	FRIABLE	NONSTICKY	NONPLASTIC	CLEAR <2.5"	SMOOTH	NONE		NONE			BAG	18	S-1	IT-7 = 8.0 IPH
				GRAVEL	COBBLES	STONES	BOULDERS																		
22-44	Very Dark Gray (10YR 3/1)	:	SANDY LOAM	0	0	0	0	SUBANGULAR BLOCKY	MODERATE	FINE	MOIST	FRIABLE	NONSTICKY	NONPLASTIC	CLEAR <2.5"	SMOOTH	FEW (5% MAX)	MEDIUM	NONE			BAG	36	S-2	
				GRAVEL	COBBLES	STONES	BOULDERS																		
44-52	Gray (10YR 5/1)		LOAM	5	0	0	0	SUBANGULAR BLOCKY	MODERATE	FINE	MOIST	FRIABLE	NONSTICKY	NONPLASTIC	CLEAR <2.5"	SMOOTH	NONE		MNY >20%	MEDIUM 5MM-15MM	DISTINCT	BAG	47	S-3	
				GRAVEL	COBBLES	STONES	BOULDERS		STRUCTU	URELESS															
52-120	Dark Yellowish Brown (10YR 3/6)	GRAVELLY	SAND	10	5	0	0	SINGLE GRAIN			WET	FRIABLE	NONSTICKY	SLIGHTLY PLASTIC			NONE		NONE			BAG	80	S-4	
								-																	



Soil Profile Pit: SPP-108

Page 1 of 1

Project: Proposed Industrial Park
Location: Old Mill Road and Hemion Road, Village of Suffern, Rockland County NY
Surface Elevation (ft): 302.0 Date Started:
Termination Depth (ft): 10.0 Date Completed: Project No.: 2803-99-005E Treetop Development, LLC Client: 302.0 10.0 SWM 10/20/21 Groundwater Comments Groundwater Data 10/20/21 (ft) (ft) Proposed Location:
Excavation
/ Test Visual Observation
Method: Logged by: Contractor: 297.4 Neighbors Property Management Groundwater JD 310 SG Backhoe Rig Type: Mottling STRUCTURE SOIL TEXTURE WATER CONTENT COLOR COARSE FRAGMENTS (%) ROOTS LAB RESULTS DEPTH (IN) Type Depth (in) Resistance to Rupture Grade Size Stickiness Plasticity Distinctness Topography Quantity Size GRAVEL COBBLES STONES BOULDERS Very Dark Brown (10YR 2/2) CMN (20% MAX) 0-8 LOAM MOIST FRIABLE NONSTICKY NONPLASTIC FINE NONE SUBANGULAR BLOCKY WEAK FINE GRAVEL COBBLES STONES BOULDERS ery Dark Grayish Brown (10YR 3/2) 8-20 LOAMY SAND MOIST FRIABLE NONSTICKY NONPLASTIC CLEAR <2.5" SMOOTH NONE NONE BAG 20 S-1 SUBANGULAR BLOCKY WEAK FINE 10 COBBLES STONES BOULDERS GRAVEL 40 S-2 20-55 SANDY LOAM MOIST FRIABLE NONSTICKY NONPLASTIC CLEAR <2.5" SMOOTH NONE NONE BAG IT-8 = 5.0 IPH SUBANGULAR MODERATE 0 GRAVEL COBBLES STONES BOULDERS STRUCTURELESS Dark Brown (10YR 3/3) 55-120 LOAM WET LOOSE NONSTICKY NONPLASTIC NONE NONE BAG 100 S-3 10 SINGLE GRAIN

Additional Remarks: Topsoil encountered between 0 and 8 inches. Refusal due to wet cave-in at approximately 10 feet below the ground surface.



Soil Profile Pit: SPP-109

Page 1 of 1

Project: Proposed Industrial Park
Location: Old Mill Road and Hemion Road, Village of Suffern, Rockland County NY
Surface Elevation (ft): 302.5 Date Started:
Termination Depth (ft): 10.0 Date Completed: Project No.: 2803-99-005E Client: Treetop Development, LLC 302.5 10.0 SWM 10/20/21 Groundwater Data Groundwater Comments 10/20/21 (ft) (ft) Proposed Location: Excavation / Test Visual Observation Method: Logged by: Contractor: 297.5 Neighbors Property Management Groundwater Light gray (10 YR 7/1) mottling 34" - 60" JD 310 SG Backhoe 2.8 Rig Type: Mottling STRUCTURE WATER CONTENT COLOR SOIL TEXTURE COARSE FRAGMENTS (%) ROOTS LAB RESULTS DEPTH (IN) Type Depth (in) Resistance to Rupture Grade Size Stickiness Distinctness Topography Quantity Size GRAVEL COBBLES STONES BOULDERS Very Dark Brown (10YR 2/2) MNY (>20% MAX) 0-10 LOAM MOIST FRIABLE NONSTICKY NONPLASTIC CLEAR <2.5" MEDIUM NONE SUBANGULAR BLOCKY WEAK FINE GRAVEL COBBLES STONES BOULDERS 10-34 MOIST FRIABLE NONSTICKY NONPLASTIC CLEAR <2.5" SMOOTH NONE NONE BAG 20 S-1 IT-9 = 8.0 IPH SUBANGULAR BLOCKY WEAK VERY FINE COBBLES STONES BOULDERS GRAVEL ery Dark Grayish Brown (10YR 3/2) BAG 40 S-2 34-60 LOAMY SAND MOIST FRIABLE NONSTICKY NONPLASTIC CLEAR <2.5" SMOOTH NONE FEW (5% MAX) FAINT SUBANGULAR BLOCKY MEDIUM GRAVEL COBBLES STONES BOULDERS STRUCTURELESS Dark Brown (10YR 3/3) 60-120 GRAVELLY WET LOOSE NONSTICKY NONPLASTIC NONE NONE BAG 80 S-3 10 SINGLE GRAIN

Additional Remarks: Topsoil encountered between 0 and 10 inches. Refusal due to wet cave-in at approximately 10 feet below the ground surface.



Soil Profile Pit: SPP-110

Page <u>1</u> of <u>1</u>

Project:	Proposed Industrial	l Park										Project No.:	2803-99-005E										
			lage of Suffern, Rock	land County NY					1				Treetop Development	t, LLC	,								
Surface Elev		303.0 10.0	Date Started:				10/20/21		Groundwa	iter Data			Depth (ft)			EL.				Groundw	ater Comments		
Termination Proposed Lo		SWM	Date Completed:	Logged by:			Scardigno		Seepage				(II) NE			(II) -							
Excavation		011111		Contractor:			roperty Managem	ent	Groundwater				5.0			298.0		Light gray (10 Y	R 7/1) mottling 3	4" - 60"			
/ Test Method:	Visual Observation			Rig Type:		JD 310	SG Backhoe		Mottling				2.8			300.2		9 9) (	,	-			
			I	ing type.					STRUCTURE		WATER		CONSISTENCY		BOU	IDARY			MOTTLING		SAM	PLING	
DEPTH (IN)	COLOR	SOIL	TEXTURE		COARSE FRA	AGMENTS (%)		Shape	Grade	Size	CONTENT	Resistance to Rupture	Stickiness	Plasticity	Distinctness	Topography	ROOTS	Quantity	Size	Contrast	Type De	oth No.	LAB RESULTS
				GRAVEL	COBBLES	STONES	BOULDERS					параго										.,	
0-12	Very Dark Brown (10YR 2/2)		LOAM	0	0	0	0	SUBANGULAR BLOCKY	WEAK	FINE	MOIST	FRIABLE	NONSTICKY	NONPLASTIC	CLEAR <2.5"	SMOOTH		RY NONE					
				GRAVEL	COBBLES	STONES	BOULDERS																
12-20	Dark Grayish Brown (10YR 4/2)		SANDY LOAM	0	0	0	0	SUBANGULAR BLOCKY	WEAK	FINE	MOIST	FRIABLE	NONSTICKY	NONPLASTIC	CLEAR <2.5"	SMOOTH	NONE	NONE			BAG 1	6 S-1	IT-10 = 4.0 IPH
				GRAVEL	COBBLES	STONES	BOULDERS																
20-34	Dark Brown (10YR 3/3)		LOAMY SAND	10	0	0	0	SUBANGULAR BLOCKY	WEAK	FINE	MOIST	FRIABLE	NONSTICKY	NONPLASTIC	CLEAR <2.5"	SMOOTH	NONE	NONE			BAG 2	6 S-2	
				GRAVEL	COBBLES	STONES	BOULDERS																
34-60	Very Dark Grayish Brown (10YR 3/2)		LOAM	0	0	0	0	SUBANGULAR BLOCKY	WEAK	FINE	MOIST	FRIABLE	NONSTICKY	NONPLASTIC			NONE	CMN (20% MA	X) MEDIUM 5MM-15MI	DISTINCT	BAG 4	2 S-3	
				GRAVEL	COBBLES	STONES	BOULDERS		STRUCTU	IRELESS													
60-120	Dark Brown (10YR 3/3)	GRAVELLY	SAND	15	10	0	0	SINGLE GRAIN			WET	LOOSE	NONSTICKY	NONPLASTIC			NONE	NONE			BAG 8	0 S-4	

Additional Remarks: Topsoil encountered between 0 and 12 inches. Refusal due to wet cave-in at approximately 10 feet below the ground surface.



Soil Profile Pit: SPP-111

Page <u>1</u> of <u>1</u>

Project:	Proposed Industrial	Park										Project No.:	2803-99-005E												
Surface Ele	Old Mill Road and H	lemion Road, Vil 305.0	lage of Suffern, Rocki Date Started:	and County NY		1	0/21/21	1			1	Client:	Treetop Development	t, LLC	1	El.			1						
Termination		9.2	Date Started: Date Completed:				0/21/21		Groundw	ater Data			Depth (ft)			EL. (B)					Groundy	water Com	ments		
		SWM	Date Completed.	Logged by:			Scardigno		Seepage				NE NE			(11)									
Proposed L Excavation	1			Contractor:			operty Managem	nent	Groundwater				4.0			301.0			Light gray (10 YR	7/1) mottling 16"	- 48*				
/ Test	Visual Observation						) SG Backhoe	T .					1.3			303.7			Light gray (10 110	771) mouning 10	- 40				
Method:			1	Rig Type:				1	Mottling								1					1			
									STRUCTURE		WATER		CONSISTENCY		BOUL	NDARY				MOTTLING			SAMPLING		
DEPTH (IN	COLOR	SOIL	TEXTURE		COARSE FRA	AGMENTS (%)		Shape	Grade	Size	CONTENT	Resistance to	0.1.1.1	ma .1 to	Distinctness	T	ROO	18	Quantity	Size	Contrast	Туре	Depth	No.	LAB RESULTS
								Snape	Grade	Size		Rupture	Stickiness	Plasticity	Distinctness	Topography			Quantity	Size	Contrast	ı ype	Depth (in)	NO.	
				GRAVEL	COBBLES	STONES	BOULDERS									İ		į		1	į				
																		1		1	1				
0-16	Very Dark Brown		LOAM			1					MOIST	FRIABLE	NONSTICKY	NONPLASTIC	CLEAR <2.5"	SMOOTH	MNY (>20%	FINE	NONE						
	(10YR 2/2)			0	0	0	0	SUBANGULAR	WEAK	FINE						l	MAX)	į		1	1				
					i	1	į.	BLOCKY								İ		į		1	į				
					1	1	i									<b>i</b>		1		1	∔				
				GRAVEL	COBBLES	STONES	BOULDERS																		
	Very Dark Grayish																	1			1				
16-48	Brown		SANDY LOAM				1				MOIST	FRIABLE	NONSTICKY	NONPLASTIC	CLEAR <2.5"	SMOOTH	NONE	1	CMN (20% MAX)	MEDIUM 5MM-15MM	DISTINCT	BAG	40	S-1	IT-11 = 5.0 IPH
	(10YR 3/2)			5	0	0	0	SUBANGULAR BLOCKY	MODERATE	FINE						l		1		Jana - I Jana	į				
						1	į											1		1					
					1	1	i									i		i –		1	+				
				GRAVEL	COBBLES	STONES	BOULDERS		STRUCTU	JRELESS						l		1		1	1				
	Dark Brown				i	i	i									l		1		1	1				
48-110	(10YR 3/3)	GRAVELLY	SAND				į.				WET	LOOSE	NONSTICKY	NONPLASTIC			NONE		NONE			BAG	90	S-2	
	, ,			10	0	0	0	SINGLE GRAIN								l		į		1	1				
					į	1										l		į		1	1				
					1	1	ļ —									ļ — —		1		1	<del> </del>			=	
					1		į											1			1				
					i	i	į											İ		İ					
							į.									l		1		1	1				
							1											1		1	1				
					1	1	į									l		1			1				
																					<b>†</b>				
					1	1	ļ									l		l		1	1				
					1	1	į									į.		ļ		1	1				
							į.																		
					1	1	į.									İ		İ		1	1				
					1	1	l											Ì		1	<u> </u>				
						1	İ					1						1							
1	1			-	1	1	<del> </del>	4				1				l		1			1	1	l	. 1	
							į.					1				l		1							
					1	1	1					1				l		1		1	1				
							1					1				l		1			1				
-	1			1	1	1	1	1			1	+	1	1	1	l	1	1	1	1	+	+		-+	
	1				1	1	-	1				1						1			1	1	1		
1	1				1	t	1	1				1				l		1		1	1	1	l	. 1	
						1	1					1				l		1			1				
1	1				1	1	1	1				1				1		1		1	1	1	l	. 1	
						1												1		1	-				
	1			-	i -	į –	<del>                                     </del>	<del>                                     </del>			1	<u> </u>				i –	1	ļ —	1	į –	<del> </del>	+	l	-+	
					1	į.	ł .					1						1			1				
1	1				1	1 -	1	1				1				l		į.		1	1	1	l	. 1	
1	1				1	1	1	1				1						1		1	1	1	1		
1	1				1	1	1	1				1				1		1		1	1	1	l	. 1	
1	1				1	1	1	1				1				1		1		1	1	1	l	. 1	
Additional	Remarks: Topsoi	Lencountered	hetween ∩ and 1∩	inches Refu	ueal due to w	et cave-in at	annrovimate	ly 0.2 feet helow	the around our	face				•								•			

Additional Remarks: Topsoil encountered between 0 and 10 inches. Refusal due to wet cave-in at approximately 9.2 feet below the ground surface.



Soil Profile Pit: <u>SPP-112</u>
Page <u>1</u> of <u>1</u>

Desires:	December of the december of	I David										Desires No.	2803-99-005E												
Location:	Proposed Industria	il Park Hemion Road, Vi	llage of Suffern, Rock	land County NY									Treetop Development	LLC											
Surface Ele	evation (ft):	306.5	Date Started:				10/21/21		Groundw	ater Data			Depth	, ===		El.					Groundw	rater Comm	ments		
	n Depth (ft): .ocation:	9.2 SWM	Date Completed:	Logged by:	:		Scardigno		Seepage				(ft) NE			(R)									
Proposed L Excavation	) (ferred Observation			Contractor:			roperty Managem		Groundwater				4.4			302.1			Light gray (10 YR	7/1) mottling 12" -	- 53"				
/ Test Method:	Visual Observation			Rig Type:	:	JD 310	) SG Backhoe		Mottling				1.0			305.5									
DEPTH (IN	COLOR		TEXTURE		COARSE FRA	CMENTS (V)			STRUCTURE		WATER		CONSISTENCY		BOUI	IDARY	ROO	те		MOTTLING			SAMPLING	3	LAB RESULTS
DEPTH (IN	COLOR	3011	LIEXTURE		COARSE FRA	AGMENTS (%)		Shape	Grade	Size	CONTENT	Resistance to Rupture	Stickiness	Plasticity	Distinctness	Topography	KOO	13	Quantity	Size	Contrast	Туре	Depth (in)	No.	LAB RESULTS
				GRAVEL	COBBLES	STONES	BOULDERS																		
0-12	Very Dark Brown (10YR 2/2)		LOAM	0	0	0	0	SUBANGULAR BLOCKY	WEAK	FINE	MOIST	FRIABLE	NONSTICKY	NONPLASTIC	CLEAR <2.5"	SMOOTH	MNY (>20% MAX)	FINE	NONE						
				GRAVEL	COBBLES	STONES	BOULDERS																		
12-28	Very Dark Grayish Brown (10YR 3/2)		LOAMY SAND	0	0	0	0	SUBANGULAR BLOCKY	WEAK	FINE	MOIST	FRIABLE	NONSTICKY	NONPLASTIC	CLEAR <2.5"	SMOOTH	NONE		CMN (20% MAX)	MEDIUM 5MM-15MM	DISTINCT	BAG	20	S-1	IT-12 = 5.0 IPH
				GRAVEL	COBBLES	STONES	BOULDERS																		
28-53	Dark Grayish Brown (10YR 4/2)		SANDY LOAM	10	0	0	0	SUBANGULAR BLOCKY	MODERATE	MEDIUM	MOIST	FRIABLE	NONSTICKY	NONPLASTIC	CLEAR <2.5"	SMOOTH	NONE		CMN (20% MAX)	FINE <5MM	FAINT	BAG	36	S-2	
				GRAVEL	COBBLES	STONES	BOULDERS		STRUCTU	JRELESS								į						ı	
53-110	Dark Brown (10YR 3/3)	GRAVELLY	SAND	10	0	0	0	SINGLE GRAIN			WET	LOOSE	NONSTICKY	NONPLASTIC			NONE		NONE			BAG	70	S-3	
																									-
					ĺ		ĺ																		
					İ		İ																		
								1																	
	1				1	į	1						1					1						. 1	

Additional Remarks: Refusal due to wet cave-in at approximately 9.2 feet below the ground surface.



Soil Profile Pit: SPP-113

roject: Proposed Industrial			,									110											
urface Elevation (ft):	302.0 Date Started:	and County NY		-	10/21/21	1			1		Depth Development,	LLC		El.									
ermination Depth (ft):	10.0 Date Completed:				10/21/21		Groundw	ater Data			(ft)			(ft)					Groundwat	er Commer	nts		
roposed Location:	SWM	Logged by	:		Scardigno		Seepage				NE												
xcavation		Contractor:		Neighbors P	roperty Managem		Groundwater				5.0			297.0									
/ Test Visual Observation Method:		Rig Type	:	JD 310	SG Backhoe		Mottling				NE			-									
							STRUCTURE		WATER		CONSISTENCY		BOUN	IDARY				MOTTLING		S/	AMPLING		
EPTH (IN) COLOR	SOIL TEXTURE		COARSE FRA	AGMENTS (%)		Shape	Grade	Size	CONTENT	Resistance to Rupture	Stickiness	Plasticity	Distinctness	Topography	ROOT	rs	Quantity	Size	Contrast	Туре	Depth (in)	No.	LAB RESULTS
		GRAVEL	COBBLES	STONES	BOULDERS																		
0-12 Very Dark Brown (10YR 2/2)	LOAM	0	0	0	0	SUBANGULAR BLOCKY	WEAK	FINE	MOIST	FRIABLE	NONSTICKY	NONPLASTIC	CLEAR <2.5"	SMOOTH	CMN (20% MAX)	FINE	NONE						
		GRAVEL	COBBLES	STONES	BOULDERS																		
12-30 Dark Brown (10YR 3/3)	SANDY LOAM	0	0	0	0	SUBANGULAR BLOCKY	WEAK	MEDIUM	MOIST	FRIABLE	NONSTICKY	NONPLASTIC	CLEAR <2.5"	SMOOTH	NONE		NONE			BAG	20	S-1	
		GRAVEL	COBBLES	STONES	BOULDERS																		
30-60 Very Dark Grayish Brown (10YR 3/2)	LOAM	0	0	0	0	SUBANGULAR BLOCKY	WEAK	FINE	MOIST	FRIABLE	NONSTICKY	NONPLASTIC	CLEAR <2.5"	SMOOTH	FEW (5% MAX)	FINE	NONE			BAG	40	S-2	IT-13 = 15.0 IPH
		GRAVEL	COBBLES	STONES	BOULDERS																		
60-120 Black (10YR 2/1)	SILTY CLAY LOAM	0	0	0	0	SUBANGULAR BLOCKY	MODERATE	FINE	WET	FRIABLE	NONSTICKY	NONPLASTIC			NONE		NONE			BAG	80	S-3	
						_																	
dditional Remarks: Refusa	al due to wet cave-in at approxim	nately 10 feet	t below the gr	ound surfac	e.				1				1										



Soil Profile Pit: <u>SPP-114</u>
Page <u>1</u> of <u>1</u>

Project:	Proposed Industrial	Park									2803-99-005E														
Location:	Old Mill Road and He	posed Industrial Park Mill Road and Hemion Road, Village of Suffern, Rockland County NY										Client:	Treetop Development	LLC											
Surface Elev		304.5 Date Star					0/21/21		Groundwa	ater Data			Depth			El.					Groundwa	ater Comm	nents		
Termination		8.3 Date Com					0/21/21						(ft)			(ft)									
Proposed Lo Excavation	cation:	SWM		Logged by:			Scardigno		Seepage				NE 6.3		1	298.2									
/ Test	Visual Observation			Contractor:			operty Managem	nent	Groundwater																
Method:			Rig Type:		JD 310	SG Backhoe		Mottling				NE			-										
DEPTH (IN)	COLOR	SOIL TEXTURE			COARSE FRA	CMENTS (%)			STRUCTURE		WATER		CONSISTENCY		BOUI	NDARY	ROOTS			MOTTLING			SAMPLING		LAB RESULTS
DEPTH (IN)	COLOR	SOIL TEXTURE			COARSE FRA	GMEN13 (%)		Shape	Grade	Size	CONTENT	Resistance to Rupture	Stickiness	Plasticity	Distinctness	Topography	ROOTS		Quantity	Size	Contrast	Туре	Depth (in)	No.	LAB RESULTS
				GRAVEL	COBBLES	STONES	BOULDERS																		
0-12	Very Dark Brown (10YR 2/2)	LO	АМ	0	0	0	0	SUBANGULAR BLOCKY	WEAK	FINE	MOIST	FRIABLE	NONSTICKY	NONPLASTIC	CLEAR <2.5"	SMOOTH	FEW (5% MAX)	MEDIUM	NONE					ı	
				GRAVEL	COBBLES	STONES	BOULDERS																		
12-24	Dark Yellowish Brown (10YR 3/4)	LO	AM	0	0	0	0	SUBANGULAR BLOCKY	WEAK	FINE	MOIST	FRIABLE	NONSTICKY	NONPLASTIC	CLEAR <2.5"	SMOOTH	NONE		NONE			BAG	16	S-1	
				GRAVEL	COBBLES	STONES	BOULDERS																		
24-60	Dark Brown (10YR 3/3)	SANDY	LOAM	0	0	0	0	SUBANGULAR BLOCKY	MODERATE	MEDIUM	MOIST	FRIABLE	NONSTICKY	NONPLASTIC	CLEAR <2.5"	SMOOTH	NONE		NONE			BAG	30	S-2	IT-14 = 18.0 IPH
				GRAVEL	COBBLES	STONES	BOULDERS																		
60-75	Very Dark Grayish Brown (10YR 3/2)	LO	AM	0	0	0	0	SUBANGULAR BLOCKY	WEAK	FINE	MOIST	FRIABLE	NONSTICKY	NONPLASTIC	CLEAR <2.5"	SMOOTH	NONE		NONE			BAG	66	S-3	
				GRAVEL	COBBLES	STONES	BOULDERS																		
75-100	Dark Brown (10YR 3/3)	SAND	LOAM	0	0	0	0	SUBANGULAR BLOCKY	WEAK	FINE	WET	FRIABLE	NONSTICKY	NONPLASTIC			NONE		NONE			BAG	90	S-4	
			<u> </u>				<u> </u>	1								l									
					1	i	1					1			1	i				<u> </u>	i				

Additional Remarks: Refusal due to wet cave-in at approximately 8.3 feet below the ground surface.



Soil Profile Pit: <u>SPP-115</u>
Page <u>1</u> of <u>1</u>

	Proposed Industrial												2803-99-005E												
		lemion Road, Vil	lage of Suffern, Rocki	land County NY									Treetop Development	t, LLC	_										
Surface Elev		308.0	Date Started:				0/21/21		Groundy	water Data			Depth			El.					Groundw	ater Comm	nents		
Termination		10.0	Date Completed:				0/21/21						(ft)			(ft)									
Proposed Lo Excavation	cation:	SWM		Logged by:			Scardigno		Seepage				NE 7.0			301.0									
/ Test				Contractor:			operty Managem	ent	Groundwater		-														
Method:				Rig Type:		JD 310	SG Backhoe		Mottling				NE												
DEPTH (IN)	COLOR	cou	TEXTURE		COARSE FRA	CMENTS (%)			STRUCTURE		WATER		CONSISTENCY		BOUI	NDARY	ROO	Te		MOTTLING		:	SAMPLING		LAB RESULTS
DEPTH (IN)	COLOR	SOIL	TEXTURE		COARSE FRA	IGMENTS (%)		Shape	Grade	Size	CONTENT	Resistance to Rupture	Stickiness	Plasticity	Distinctness	Topography	ROO	13	Quantity	Size	Contrast	Туре	Depth (in)	No.	LAB RESULTS
				GRAVEL	COBBLES	STONES	BOULDERS														ļ				
0-14	Very Dark Brown (10YR 2/2)		LOAM	0	0	0	0	SUBANGULAR BLOCKY	WEAK	FINE	MOIST	FRIABLE	NONSTICKY	NONPLASTIC	CLEAR <2.5"	SMOOTH	MNY (>20% MAX)	MEDIUM	NONE					ı	
				GRAVEL	COBBLES	STONES	BOULDERS																		
14-48	Very Dark Grayish Brown (10YR 3/2)		SANDY LOAM	10	5	0	0	SUBANGULAR BLOCKY	MODERATE	MEDIUM	MOIST	FRIABLE	NONSTICKY	NONPLASTIC	CLEAR <2.5"	SMOOTH	NONE		NONE			BAG	36	S-1	IT-15 = 15.0 IPH
				GRAVEL	COBBLES	STONES	BOULDERS		STRUCT	TURELESS															
48-84	Dark Brown (10YR 3/3)	GRAVELLY	SAND	10	5	0	0	SINGLE GRAIN			MOIST	LOOSE	NONSTICKY	NONPLASTIC	CLEAR <2.5"	SMOOTH	NONE		NONE			BAG	56	S-2	
				GRAVEL	COBBLES	STONES	BOULDERS		STRUCT	TURELESS															
84-120	Dark Brown (10YR 3/3)	GRAVELLY	SAND	15	10	0	0	SINGLE GRAIN			WET	LOOSE	NONSTICKY	NONPLASTIC			NONE		NONE			BAG	90	S-3	
							<u> </u>								-			1			-			+	
							ļ —	1																	
																					İ				-
								1																i	
				1	!	!	l .				1			1		<u> </u>		1		1	1			L	

Additional Remarks: Topsoil encountered between 0 and 14 inches. Refusal due to wet cave-in at approximately 10 feet below the ground surface.



Soil Profile Pit: SPP-116

oject: P	roposed Industrial	Park										Project No.:	2803-99-005E												
			lage of Suffern, Rocki	land County NY									Treetop Development	, LLC											
rface Elevat		310.0 10.0	Date Started:				10/22/21		Groundy	water Data			Depth (ft)			El. (ft)					Groundw	ater Comn	nents		
oposed Loc		SWM	Date Completed:	Logged by:			Scardigno		Seepage				NE NE			(II)									
cavation				Contractor:			roperty Managem		Groundwater				5.8			304.2			Light gray (10 YR	7/1) mottling 25"	- 43"				
/Test \ Method:	/isual Observation			Rig Type:		JD 310	SG Backhoe		Mottling				2.1			307.9									
EPTH (IN)	COLOR		TEXTURE	5 71	COARSE FRA				STRUCTURE		WATER		CONSISTENCY		BOUN	IDARY	ROOT			MOTTLING			SAMPLING		LAB RESULTS
EPIH (IN)	COLOR	SOIL	TEXTURE		COARSE FRA	KGMENIS (%)		Shape	Grade	Size	CONTENT	Resistance to Rupture	Stickiness	Plasticity	Distinctness	Topography	ROOI	3	Quantity	Size	Contrast	Туре	Depth (in)	No.	LAB RESULTS
				GRAVEL	COBBLES	STONES	BOULDERS																		
0-16	/ery Dark Brown (10YR 2/2)		LOAM	0	0	0	0	SUBANGULAR BLOCKY	WEAK	FINE	MOIST	FRIABLE	NONSTICKY	NONPLASTIC	CLEAR <2.5"	SMOOTH	CMN (20% MAX)	FINE	NONE						
				GRAVEL	COBBLES	STONES	BOULDERS																		
16-25	Dark Grayish Brown (10YR 4/2)		LOAM	0	0	0	0	SUBANGULAR BLOCKY	WEAK	FINE	MOIST	FRIABLE	NONSTICKY	NONPLASTIC	CLEAR <2.5"	SMOOTH	NONE		NONE			BAG	22	S-1	IT-16 = 19.0 IPH
				GRAVEL	COBBLES	STONES	BOULDERS																		
25-43	ery Dark Grayish Brown (10YR 3/2)		LOAM	0	0	0	0	SUBANGULAR BLOCKY	WEAK	FINE	MOIST	FRIABLE	NONSTICKY	NONPLASTIC	CLEAR <2.5"	SMOOTH	FEW (5% MAX)	FINE	FEW (5% MAX)	FINE <5MM	FAINT	BAG	32	S-2	
				GRAVEL	COBBLES	STONES	BOULDERS		STRUCT	TURELESS															
43-70	Dark Brown (10YR 3/3)	GRAVELLY	SAND	15	10	0	0	SINGLE GRAIN			MOIST	LOOSE	NONSTICKY	NONPLASTIC	CLEAR <2.5"	SMOOTH	NONE		NONE			BAG	50	S-3	
				GRAVEL	COBBLES	STONES	BOULDERS		STRUCT	TURELESS															
70-120	Dark Brown (10YR 3/3)	GRAVELLY	SAND	15	10	0	0	SINGLE GRAIN			WET	LOOSE	NONSTICKY	NONPLASTIC			NONE		NONE			BAG	80	S-4	
																_									



Soil Profile Pit: SPP-117

oject:	Proposed Industrial	Park										Project No.:	2803-99-005E												
	Old Mill Road and H	emion Road, Villag		and County NY									Treetop Development	LLC											
rface Elevermination			Date Started: Date Completed:		-		10/22/21		Ground	water Data			Depth (ft)			El. (ft)					Groundwa	ater Commen	nts		
oposed Lo		SWM	Date Completed.	Logged by:	:	J.	Scardigno		Seepage				NE												
xcavation	Visual Observation			Contractor:			roperty Managem		Groundwater				7.0			303.0									
Method:	Visual Observation			Rig Type:		JD 310	0 SG Backhoe		Mottling				NE												
	COLOD								STRUCTURE		WATER		CONSISTENCY		BOUN	IDARY	ROO	70		MOTTLING		SA	AMPLING		
EPTH (IN)	COLOR	SOIL II	EXTURE		COARSE FRA	KGMENIS (%)		Shape	Grade	Size	CONTENT	Resistance to Rupture	Stickiness	Plasticity	Distinctness	Topography	ROO	15	Quantity	Size	Contrast	Type [	Depth (in)	No.	LAB RESULTS
				GRAVEL	COBBLES	STONES	BOULDERS																		
0-10	Very Dark Brown (10YR 2/2)		LOAM	0	0	0	0	SUBANGULAR BLOCKY	WEAK	FINE	MOIST	FRIABLE	NONSTICKY	NONPLASTIC	CLEAR <2.5"	SMOOTH	CMN (20% MAX)	FINE	NONE						
				GRAVEL	COBBLES	STONES	BOULDERS																		
10-16	Dark Grayish Brown (10YR 4/2)		LOAMY SAND	10	0	0	0	SUBANGULAR BLOCKY	WEAK	FINE	MOIST	FRIABLE	NONSTICKY	NONPLASTIC	CLEAR <2.5"	SMOOTH	NONE		NONE			BAG	12	S-1	
				GRAVEL	COBBLES	STONES	BOULDERS																		
16-47	Very Dark Grayish Brown (10YR 3/2)		SAND	0	0	0	0	SUBANGULAR BLOCKY	WEAK	MEDIUM	MOIST	FRIABLE	NONSTICKY	NONPLASTIC	CLEAR <2.5"	SMOOTH	CMN (20% MAX)	MEDIUM	NONE			BAG	30	S-2	IT-17 = 5.0 IPH
				GRAVEL	COBBLES	STONES	BOULDERS		STRUCT	TURELESS															
47-84	Dark Brown (10YR 3/3)		SAND	10	5	0	0	SINGLE GRAIN			MOIST	LOOSE	NONSTICKY	NONPLASTIC	CLEAR <2.5"	SMOOTH	NONE		NONE			BAG	50	S-3	
				GRAVEL	COBBLES	STONES	BOULDERS		STRUCT	TURELESS															
84-120	Dark Brown (10YR 3/3)	GRAVELLY	SAND	15	10	0	0	SINGLE GRAIN			WET	LOOSE	NONSTICKY	NONPLASTIC			NONE		NONE			BAG	90	S-4	
								-																	
					İ																	.			



Soil Profile Pit: SPP-118
Page 1 of 1

Project: Proposed Industrial Park
Location: Old Mill Road and Hemion Road, Village of Suffern, Rockland County NY
Surface Elevation (ft): 312.0 Date Started:
Termination Depth (ft): 10.0 Date Completed: Project No.: 2803-99-005E Treetop Development, LLC Client: 10/22/21 312.0 10.0 SWM Groundwater Comments Groundwater Data (ft) (ft) Proposed Location:
Excavation
/ Test Visual Observation
Method: Logged by: Contractor: 304.0 Neighbors Property Management Groundwater JD 310 SG Backhoe Rig Type: Mottling STRUCTURE WATER CONTENT COLOR SOIL TEXTURE COARSE FRAGMENTS (%) ROOTS LAB RESULTS DEPTH (IN) Type Depth (in) Resistance to Rupture Grade Size Stickiness Distinctness Topography Quantity Size GRAVEL COBBLES STONES BOULDERS Very Dark Brown (10YR 2/2) CMN (20% MAX) 0-12 LOAM MOIST FRIABLE NONSTICKY NONPLASTIC FINE NONE SUBANGULAR BLOCKY WEAK FINE GRAVEL COBBLES STONES BOULDERS 12-20 SANDY LOAM MOIST FRIABLE NONSTICKY NONPLASTIC CLEAR <2.5" SMOOTH NONE NONE BAG 18 S-1 SUBANGULAR BLOCKY WEAK MEDIUM STRUCTURELESS COBBLES STONES BOULDERS GRAVEL 35 S-2 20-96 GRAVELLY MOIST LOOSE NONSTICKY NONPLASTIC CLEAR <2.5" SMOOTH NONE NONE BAG IT-18 = 24.0 IPH 15 0 SINGLE GRAIN GRAVEL COBBLES STONES BOULDERS STRUCTURELESS Dark Brown (10YR 3/3) 96-120 GRAVELLY WET LOOSE NONSTICKY NONPLASTIC NONE NONE BAG 106 S-3 15 SINGLE GRAIN

Additional Remarks: Topsoil encountered between 0 and 12 inches. SPP-18 was terminated at approximately 10 feet below the ground surface.



Soil Profile Pit: SPP-119

Project:	Proposed Industrial	Park emion Road, Village of Suft	lorn Bookland C	County MV									2803-99-005E Treetop Development,	110											-
Surface Ele		309.0 Date Star	em, Rockiand C	County NY		1	10/25/21						Depth Development,	LLU		El.									
Termination		3.0 Date Con					10/25/21		Groundw	ater Data			(ft)			(ft)					Groundw	vater Comr	ments		
Proposed Le Excavation		SWM		Logged by:		J.:	Scardigno		Seepage				NE												
				ontractor:		Neighbors Pr	roperty Managen		Groundwater				0.5			308.5									
/ Test Method:	Visual Observation			Rig Type:		JD 310	SG Backhoe		Mottling				NE			-									
		*							STRUCTURE				CONSISTENCY		BOUL	NDARY				MOTTLING			SAMPLING	3	
DEPTH (IN)	COLOR	SOIL TEXTURE			COARSE FRA	AGMENTS (%)					WATER CONTENT			1		1	ROOT	rs				ļ.,			LAB RESULTS
								Shape	Grade	Size	CONTENT	Resistance to Rupture	Stickiness	Plasticity	Distinctness	Topography			Quantity	Size	Contrast	Type	Depth (in)	No.	
							1					Kupture						,		-	-		(111)	-	
			G	GRAVEL	COBBLES	STONES	BOULDERS																		
	Very Dark Brown					1	ļ											1							
0-6	(10YR 2/2)	LC	MAG				1 .	SUBANGULAR	WEAK	FINE	MOIST	FRIABLE	NONSTICKY	NONPLASTIC	CLEAR <2.5"	SMOOTH	FEW (5% MAX)	FINE	NONE	i	i				
				0	0	0	0	BLOCKY	WEAK	FINE						ļ				1				1	
																		•						1	
			_	GRAVEL	COBBLES	STONES	BOULDERS																		
			G	SPORVEL	COBBLES	STUNES	BOULDERS									1		1		1	1			1	
	Dark Yellowish					ļ	1						Henemann			1	NONE	ļ			1	BAG	18	S-1	
6-36	Brown (10YR 3/4)	LC	MAM	10	0	0	0	SUBANGULAR	MODERATE	FINE	WET	FRIABLE	NONSTICKY	NONPLASTIC			NONE		NONE			BAG	10	3-1	IT-19 = 5.0 IPH
	(			10	Ů		1 "	BLOCKY	MODERATE												ĺ			1	
1						į	-					1						ĺ		1	į		1		
							+	-								ļ				1				1	
																								1	
							1											1						1	
						-	-									-		-			-	+ -		-	
						İ	į									İ				į	İ			1	
							·											1						1	
					ļ	ļ										į		,		1	ļ			1	
																								1	
						İ										İ		1		İ	İ			1	
							1																		
							1																		
					ļ	1										1		1		1	1			1	
																								1	
																		1						1	
						1															ļ				
1						į	į					1						ļ		ĺ	į		1		
1			-		<b> </b>	-	1	1				1				1		}		1	1		1		
1				j								1				1				1			1		
1						į	į					1						1		1	į		1		
1						İ						1						1			İ		1		
$\vdash$	1				ļ — —	ļ	!	1			1	+	1		1	1	1	-	1	1	!	+	l —	-+	
						İ	1					1						1			İ				
												1									İ			.	
												1						1						.	
1					į	ļ						1				İ		1		1	İ		1		
1				j		1	1					1				1		-		1	1		1		
						İ	İ											1		ļ	İ				
1			<u> </u>			ļ	1	4				1				1		}		1	1		1		
1						1						1						1			1		1		
1						į	į					1						1		1	į		1		
				į								1									İ			.	
					<u> </u>	!	1	1				1			1	1		1	l	1	!				
Additional	Remarks: Refusa	Il due to wet cave-in ap	proximately the	hree feet l	below the gre	ound surfac	e.																		



Soil Profile Pit: <u>SPP-120</u>
Page <u>1</u> of <u>1</u>

	Proposed Industrial												2803-99-005E												
Location: Surface Ele		Hemion Road, Vi 313.0	Date Started:	and County NY		1	0/25/21						Treetop Development Depth	LLC	1	El.			ı						
Termination		10.0	Date Started: Date Completed:		-		0/25/21		Groundwa	ter Data			(ft)			(ft)					Groundwa	ater Comm	nents		
Proposed Le Excavation		SWM		Logged by:	:		cardigno		Seepage				NE												
Excavation	Visual Observation			Contractor:			operty Managem		Groundwater				6.0			307.0									
Method:	Visual Observation			Rig Type:		JD 310	SG Backhoe		Mottling				NE			-									
									STRUCTURE		WATER		CONSISTENCY		BOU	IDARY	ROOT			MOTTLING			SAMPLING	3	
DEPTH (IN)	COLOR	SOIL	TEXTURE		COARSE FRA	AGMENTS (%)		Shape	Grade	Size	CONTENT	Resistance to Rupture	Stickiness	Plasticity	Distinctness	Topography	ROOT	18	Quantity	Size	Contrast	Туре	Depth (in)	No.	LAB RESULTS
				GRAVEL	COBBLES	STONES	BOULDERS																		
0-12	Very Dark Brown (10YR 2/2)		LOAM	0	0	0	0	SUBANGULAR BLOCKY	WEAK	FINE	MOIST	FRIABLE	NONSTICKY	NONPLASTIC	CLEAR <2.5"	SMOOTH	MNY (>20% MAX)	FINE	NONE						
				GRAVEL	COBBLES	STONES	BOULDERS																		
12-32	Very Dark Grayish Brown (10YR 3/2)		SANDY LOAM	10	5	0	0	SUBANGULAR BLOCKY	MODERATE	MEDIUM	MOIST	FRIABLE	NONSTICKY	NONPLASTIC	CLEAR <2.5"	SMOOTH	FEW (5% MAX)	FINE	NONE			BAG	28	S-1	
				GRAVEL	COBBLES	STONES	BOULDERS																		
32-72	Dark Brown (10YR 3/3)		LOAMY SAND	10	5	0	0	SUBANGULAR BLOCKY	MODERATE	FINE	MOIST	FRIABLE	NONSTICKY	NONPLASTIC	CLEAR <2.5"	SMOOTH	NONE		NONE			BAG	36	S-2	IT-20 = 10.0 IPH
				GRAVEL	COBBLES	STONES	BOULDERS		STRUCTU	RELESS															
72-120	Dark Brown (10YR 3/3)	GRAVELLY	SAND	15	10	0	0	SINGLE GRAIN			WET	LOOSE	NONSTICKY	NONPLASTIC			NONE		NONE			BAG	80	S-3	
					<del>                                     </del>			-																	
					1																				
					<u>i                                      </u>	<u> </u>	į					1						<u> </u>		<u>i</u>	i				

Additional Remarks: SPP-20 was terminated at approximately 10 feet below the ground surface.



Soil Profile Pit: <u>SPP-121</u>
Page <u>1</u> of <u>1</u>

	Proposed Industrial												2803-99-005E												
			lage of Suffern, Rock	land County NY			0/25/21						Treetop Development,	LLC	1										
Surface Ele Termination		311.0 15.0	Date Started: Date Completed:				0/25/21		Groundwa	ter Data			Depth (ft)			El.					Groundw	ater Comn	ments		
Proposed L Excavation		SWM	Date Completed.	Logged by:	:		Scardigno		Seepage				NE												
Excavation / Test				Contractor:			operty Managem		Groundwater				8.3			302.7			Light gray (10 YR	7/1) mottling 48"	- 100"				
Method:	Visual Observation			Rig Type:		JD 310	SG Backhoe		Mottling				4.0			307.0									
									STRUCTURE		WATER		CONSISTENCY		BOUN	IDARY	ROO			MOTTLING			SAMPLIN	•	
DEPTH (IN)	COLOR	SOIL	TEXTURE		COARSE FRA	AGMENTS (%)		Shape	Grade	Size	CONTENT	Resistance to Rupture	Stickiness	Plasticity	Distinctness	Topography	ROO	18	Quantity	Size	Contrast	Туре	Depth (in)	No.	LAB RESULTS
				GRAVEL	COBBLES	STONES	BOULDERS																		
0-11	Very Dark Brown (10YR 2/2)		LOAM	0	0	0	0	SUBANGULAR BLOCKY	WEAK	FINE	MOIST	FRIABLE	NONSTICKY	NONPLASTIC	CLEAR <2.5"	SMOOTH	MNY (>20% MAX)	FINE	NONE						
				GRAVEL	COBBLES	STONES	BOULDERS																		
11-32	Very Dark Grayish Brown (10YR 3/2)		SANDY LOAM	10	5	0	0	SUBANGULAR BLOCKY	MODERATE	MEDIUM	MOIST	FRIABLE	NONSTICKY	NONPLASTIC	CLEAR <2.5"	SMOOTH	FEW (5% MAX)	FINE	NONE			BAG	20	S-1	
				GRAVEL	COBBLES	STONES	BOULDERS											l			İ				
32-48	Dark Grayish Brown (10YR 4/2)		LOAMY SAND	10	5	0	0	SUBANGULAR BLOCKY	MODERATE	FINE	MOIST	FRIABLE	NONSTICKY	NONPLASTIC	CLEAR <2.5"	SMOOTH	MNY (>20% MAX)	MEDIUM	NONE			BAG	40	S-2	IT-21 = 15.0 IPH
				GRAVEL	COBBLES	STONES	BOULDERS		STRUCTU	RELESS															
48-100	Dark Brown (10YR 3/3)	GRAVELLY	SAND	15	10	0	0	SINGLE GRAIN			MOIST	LOOSE	NONSTICKY	NONPLASTIC	CLEAR <2.5"	SMOOTH	NONE		FEW (5% MAX)	FINE <5MM	FAINT	BAG	88	S-3	
				GRAVEL	COBBLES	STONES	BOULDERS		STRUCTU	RELESS															
100-180	Dark Brown (10YR 3/3)	GRAVELLY	SAND	15	10	0	0	SINGLE GRAIN			WET	LOOSE	NONSTICKY	NONPLASTIC	CLEAR <2.5"	SMOOTH	NONE		NONE			BAG	110	S-4	
														1											
								1																	
			-																						
	1			1	1	!	1	1				1	1	l	1					1	1				

Additional Remarks: Topsoil encountered between 0 and 11 inches. Fill encountered between 11 and 32 inches. Buried root mat encountered 32" - 48". SPP-21 was terminated at approximately 15 feet below the ground surface.



Soil Profile Pit: <u>SPP-122</u>

Page <u>1</u> of <u>1</u>

Project: Proposed Industrial Park
Location: Old Mill Road and Hemion Road, Village of Suffern, Rockland County NY
Surface Elevation (ft): 310.0 Date Started:
Termination Depth (ft): 10.0 Date Completed: Project No.: 2803-99-005E Treetop Development, LLC Client: 10/22/21 310.0 10.0 SWM Groundwater Comments Groundwater Data (ft) (ft) Proposed Location:
Excavation
/ Test Visual Observation
Method: Logged by: Contractor: 302.7 Neighbors Property Management Groundwater JD 310 SG Backhoe Rig Type: Mottling STRUCTURE WATER CONTENT COLOR SOIL TEXTURE COARSE FRAGMENTS (%) ROOTS LAB RESULTS DEPTH (IN) Type Depth (in) Resistance to Rupture Grade Size Stickiness Distinctness Topography Quantity Size GRAVEL COBBLES STONES BOULDERS Very Dark Brown (10YR 2/2) CMN (20% MAX) 0-12 LOAM MOIST FRIABLE NONSTICKY NONPLASTIC FINE NONE SUBANGULAR BLOCKY WEAK FINE GRAVEL COBBLES STONES BOULDERS 12-24 FRIABLE NONSTICKY NONPLASTIC CLEAR <2.5" SMOOTH NONE NONE BAG 18 S-1 SUBANGULAR MODERATE VERY FINE BLOCKY 0 STRUCTURELESS COBBLES STONES BOULDERS GRAVEL 36 S-2 24-88 GRAVELLY MOIST FRIABLE NONSTICKY NONPLASTIC CLEAR <2.5" SMOOTH NONE NONE BAG IT-22 = 19.0 IPH (10YR 4/3) 10 0 SINGLE GRAIN GRAVEL COBBLES STONES BOULDERS STRUCTURELESS 88-120 GRAVELLY WET LOOSE NONSTICKY NONPLASTIC NONE NONE BAG 100 S-3 15 SINGLE GRAIN

Additional Remarks: Topsoil encountered between 0 and 12 inches. SPP-22 was terminated at approximately 10 feet below the ground surface.



Soil Profile Pit: <u>SPP-123</u>
Page <u>1</u> of <u>1</u>

Location:	Proposed Industria	il Park Hemion Road, Vi	llage of Suffern, Rock	land County NY									2803-99-005E Treetop Development	t LLC											
Surface Ele	evation (ft):	311.0	Date Started:				0/22/21		Grounds	water Data			Depth	,		El.					Groundw	ater Comn	nents		
	n Depth (ft):	10.0	Date Completed:				0/22/21 Scardigno						(ft) NE			(ft)									
Proposed L Excavation	_ocation:	SWM		Logged by: Contractor:			operty Managem		Seepage Groundwater				6.4			304.6			Light gray (10 YR	7(4)	771				
/ Test	Visual Observation			Rig Type:			SG Backhoe	F	Mottling				3.3			307.7			Light gray (10 TK	r/1) mouning 40	-11				
Method:				Rig Type:					STRUCTURE				CONSISTENCY		BOUN	NDARY				MOTTLING			SAMPLING	3	
DEPTH (IN	) COLOR	SOII	TEXTURE		COARSE FRA	AGMENTS (%)		Shape	Grade	Size	WATER CONTENT	Resistance to	Stickiness	Plasticity	Distinctness	Topography	ROO	TS	Quantity	Size	Contrast	Туре	Depth (in)	No.	LAB RESULTS
				GRAVEL	COBBLES	STONES	BOULDERS			1		Rupture						I					(in)	,	
0-16	Dark Grayish Brown (10YR 4/2)		LOAM	0	0	0	0	SUBANGULAR BLOCKY	WEAK	FINE	MOIST	FRIABLE	NONSTICKY	NONPLASTIC	CLEAR <2.5"	SMOOTH	CMN (20% MAX)	FINE	NONE						
				GRAVEL	COBBLES	STONES	BOULDERS																		
16-40	Very Dark Grayish Brown (10YR 3/2)		LOAM	0	0	0	0	SUBANGULAR BLOCKY	WEAK	FINE	MOIST	FRIABLE	NONSTICKY	NONPLASTIC	CLEAR <2.5"	SMOOTH	CMN (20% MAX)	MEDIUM	NONE			BAG	25	S-1	IT-23 = 15.0 IPH
				GRAVEL	COBBLES	STONES	BOULDERS																		
40-77	Gray (10YR 6/1)		SANDY CLAY LOAM	0	0	0	0	SUBANGULAR BLOCKY	WEAK	FINE	MOIST	FRIABLE	NONSTICKY	NONPLASTIC	CLEAR <2.5"	SMOOTH	NONE		CMN (20% MAX)	FINE <5MM	DISTINCT	BAG	50	S-2	
				GRAVEL	COBBLES	STONES	BOULDERS		STRUCT	URELESS														ı	
77-120	Dark Brown (10YR 3/3)	GRAVELLY	SAND	10	5	0	0	SINGLE GRAIN			WET	LOOSE	NONSTICKY	NONPLASTIC			NONE		NONE			BAG	90	S-3	
																					ĺ				
																									-
						1					1	1	1			<u> </u>		<u> </u>							

Additional Remarks: Topsoil encountered between 0 and 16 inches. Refusal due to wet cave-in at approximately 10 feet below the ground surface.



Soil Profile Pit: SPP-124

Page <u>1</u> of <u>1</u>

Project:	Proposed Industrial	Park										Project No.:	2803-99-005E												
			lage of Suffern, Rocki	and County NY			10/21/21					Client:	Treetop Developmen	t, LLC											
Surface Ele		307.0	Date Started:				10/21/21		Ground	water Data			Depth (ft)			El.					Ground	water Com	ments		
Termination		10.0 SWM	Date Completed:	Logged by:			Scardigno		e				NE			(II)									
Proposed L Excavation	ocation:	OWW		Contractor:			roperty Managem	ent	Seepage Groundwater				7.1			299.9			1						
/ Test	Visual Observation						) SG Backhoe	F					NE			-			1						
Method:				Rig Type:	:	30 310	J 3G Dackilde	1	Mottling			1					1								
									STRUCTURE		WATER		CONSISTENCY		BOUI	NDARY				MOTTLING			SAMPLIN	3	
DEPTH (IN)	COLOR	SOIL	TEXTURE		COARSE FRA	AGMENTS (%)					CONTENT	Resistance to					ROC	TS			1 .	_	Denth	T	LAB RESULTS
								Shape	Grade	Size		Rupture	Stickiness	Plasticity	Distinctness	Topography			Quantity	Size	Contrast	Туре	Depth (in)	No.	
				GRAVEL	COBBLES	STONES	BOULDERS									i		i		1	i i				
				GIONVEL	COBBLES	STORES	BOOLDERS											İ		1	į.				
0-13	Very Dark Brown		LOAM		į	1	i						Henemann		CLEAR <2.5"	SMOOTH	CMN (20%		NONE	İ	1				
0-13	(10YR 2/2)		LOAM	0	0	0	0	SUBANGULAR	WEAK	FINE	MOIST	FRIABLE	NONSTICKY	NONPLASTIC	CLEAR <2.5	SMOOTH	MAX)	MEDIUM	NONE	İ	1				
				0	U	U	U	BLOCKY	WEAR	FINE								İ		1	į.				
					1	1	1											1		1	İ				
				0011151	0000150	OFFICE	001110500									į		į		1	į.				
				GRAVEL	COBBLES	STONES	BOULDERS								1	l	1	İ		İ					
	Very Dark Grayish				1	1	1									l		į		1	1				
13-85	Brown		SANDY LOAM		1	1	1	SUBANGULAR			MOIST	FRIABLE	NONSTICKY	NONPLASTIC	CLEAR <2.5"	SMOOTH	NONE	1	NONE	1	İ	BAG	30	S-1	IT-24 = 12.0 IPH
	(10YR 3/2)			10	5	0	0	BLOCKY	WEAK	FINE						İ		į		1	1				
					1	1	į									l		į		1	1				
				<b> </b>	ļ	<del> </del>	<del> </del>									ļ		<u> </u>		<del> </del>	<del> </del>			_	
				GRAVEL	COBBLES	STONES	BOULDERS		STRUCT	URELESS						İ		į		į	į.				
					1													1		-	1				
85-120	Dark Brown (10YR 3/3)	GRAVELLY	SAND		1	1	į				WET	LOOSE	NONSTICKY	NONPLASTIC		l	NONE	į	NONE	1	1	BAG	100	S-2	
	(101K 3/3)			15	10	0	0	SINGLE GRAIN								i		i		İ	1				
					ļ	1										l		1		1	1				
					İ	į .	i									î		1		i	1				
					1		1											Ì		1	1				
					<del></del>	<u> </u>		-								İ		į		į	į.				
					1													1		1	1				
					1													1		1	1				
					1		1											Ì		1	1				
					i	1	1									1		l		1	1				
					1	1	1									l		ļ		1	į.				
					<u> </u>	1										İ		į		į	1				
					j	1	1									İ		į		į	1				
					1	1	1									l		ļ		1	į.				
					İ	1	1									l		į		ļ	į				
1	1			1	1	1	1	1			1			1	1	l	1	1	1	1	1	1			
					1	1	1									l .		l I			1				
1					1	1	1	1						1		l	1	İ	1	1	İ	1			
1				1	1	1	1							1		1	1	1	1	1	1	1			
					1			1							1	l	1	İ		İ					
					1			1							1	l	1	į.		İ					
1	1			1			1	1			1			1	1	1	1	1	1		1	1			
				1	İ	1	1	1			1	1	1	1	1	į	1	1	i -	1	1	1			
1					<u> </u>	<u>i                                      </u>	1							1		1	1	į	1	1	1	1			
1				1		1	1							1		l	1	1	1	1	1	1			
1				1	1	1	1							1		l	1	1	1	1	1	1			
1				1	1	1	1							1		l	1	1	1	1	1	1			
1				1	ļ		1							1		l	1	1	1	į	1	1			
-				<b> </b>	<del> </del>	!	1	<u> </u>								i		<del>i                                      </del>		1	<del>1</del>	+			
						İ	İ	1							1	1	1	İ			1				
	1				1	1	1	1			1			1	1	l	1	1	1	1	1	1			
					1	1	1	1							1	l	1	İ		İ	1				
1				1	į	1	1							1		l	1	į.	1	İ	I	1			
1				1	1	1	1							1		l	1	1	1	1	1	1			
				L	1	1	i	1			1	1	l	1	1	1	1	<u>i                                      </u>	l	<u> </u>	1				
Additional	Remarks: Topsoil	Lencountered	hetween 0 and 13	inches Refi	ue at due to w	et cave-in at	t annrovimate	dy 10 feet helow t	the around eu	rface															

Additional Remarks: Topsoil encountered between 0 and 13 inches. Refusal due to wet cave-in at approximately 10 feet below the ground surface.



Soil Profile Pit: SPP-125

Page <u>1</u> of <u>1</u>

Project:	Proposed Industrial	l Park										Project No.:	2803-99-005E												
Location: Surface Ele	Old Mill Road and H	demion Road, Vil 307.0	lage of Suffern, Rocki Date Started:	and County NY		1	0/21/21				1		Treetop Developmen	t, LLC		El.			1						
	evation (ft): in Depth (ft):	307.0	Date Started: Date Completed:				0/21/21		Groundw	vater Data			Depth (ft)			EL. (B)					Groundy	vater Com	ments		
Proposed I	ocation:	SWM	Date Completed.	Logged by			Scardigno		Seepage				NE NE			(11)									
Proposed L Excavation	n			Contractor:			operty Managem		Groundwater				6.0			301.0									
/ Test	Visual Observation						SG Backhoe						NE												
Method:	1		1	Rig Type				1	Mottling								1					1			
									STRUCTURE		WATER		CONSISTENCY		BOU	NDARY				MOTTLING			SAMPLIN	,	
DEPTH (IN)	) COLOR	SOIL	TEXTURE		COARSE FRA	AGMENTS (%)		Shape	Grade	Size	CONTENT	Resistance to	e-1 1 1	m	Distinctness	T	ROO	115	Quantity	Size	Contrast	Туре	Depth	No.	LAB RESULTS
								Shape	Grade	Size		Rupture	Stickiness	Plasticity	Distilictiess	Topography			Quantity	3126	Contrast	Type	Depth (in)	140.	
				GRAVEL	COBBLES	STONES	BOULDERS									İ		į		į	İ			.	
																		1		1	1			.	
0-16	Dark Grayish Brown (10YR 4/2)		LOAM	0	0	0	0	SUBANGULAR BLOCKY	WEAK	FINE	MOIST	FRIABLE	NONSTICKY	NONPLASTIC	CLEAR <2.5"	SMOOTH	MNY (>20% MAX)	MEDIUM	NONE						
				GRAVEL	COBBLES	STONES	BOULDERS																		
16-34	Very Dark Grayish Brown (10YR 3/2)		SANDY LOAM	0	0	0	0	SUBANGULAR BLOCKY	MODERATE	FINE	MOIST	FRIABLE	NONSTICKY	NONPLASTIC	CLEAR <2.5"	SMOOTH	NONE		NONE			BAG	25	S-1	IT-25 = 11.0 IPH
				GRAVEL	COBBLES	STONES	BOULDERS																	1	
34-72	Gray (10YR 6/1)		LOAMY SAND	10	5	0	0	SUBANGULAR BLOCKY	WEAK	MEDIUM	MOIST	FRIABLE	NONSTICKY	NONPLASTIC	CLEAR <2.5"	SMOOTH	NONE		NONE			BAG	44	S-2	
				GRAVEL	COBBLES	STONES	BOULDERS		STRUCTU	URELESS														i	
72-90	Dark Brown (10YR 3/3)	GRAVELLY	SAND	15	10	0	0	SINGLE GRAIN			WET	LOOSE	NONSTICKY	NONPLASTIC			NONE		NONE			BAG	90	S-3	
																								ı	
																								$\vdash$	
								-																	
								1																	
								1																	
																								ı	
Additional	I Pamarke: Toneoi	il encountered	between 0 and 16	inches Ref	ueal due to we	et cave-in at	annrovimate	ly 7 5 feet helow	the around eur	ırface	I	1	1	+	1	:	1		I .			1			

Additional Remarks: Topsoil encountered between 0 and 16 inches. Refusal due to wet cave-in at approximately 7.5 feet below the ground surface.



Soil Profile Pit: SPP-126

oject:																								
cation: rface Elev	Old Mill Road and H	emion Road, Vill 317.0	lage of Suffern, Rocki Date Started:	and County NY		- 1	0/25/21		1			Client:	Treetop Development	I, LLG	1	El.								
	ation (ft): Depth (ft):	317.0	Date Started: Date Completed:				0/25/21		Groundy	water Data			Depth (ft)			EL (ft)				Groundy	water Com	ments		
rmination	Depth (It):	SWM	Date Completed:	Logged by:			Scardigno		Seepage				NE NE			(11)								
oposed Lo ccavation	Cation.	011111		Contractor:			operty Managem	ent	Groundwater				NE											
/ Test	Visual Observation						SG Backhoe						NE											
Method:				Rig Type:		30 310	30 backing		Mottling			1												
									STRUCTURE		WATER		CONSISTENCY		BOUN	IDARY			MOTTLING			SAMPLIN	IG	
EPTH (IN)	COLOR	SOIL TEXTURE COARSE FRAGMENTS (%)  Shape  GRAVEL COBBLES STONES BOULDERS  OWN EXTREMELY CAUD.									CONTENT	Resistance to				1	ROOT			1		Donath	$\overline{}$	LAB RESULTS
								Shape	Grade	Size		Rupture	Stickiness	Plasticity	Distinctness	Topography		Quanti	ty Size	Contrast	Type	Depth (in)	No.	
					1							Rupture								1		()		
				GRAVEL	COBBLES	STONES	BOULDERS		STRUCT	URELESS									į.	1				
	Very Dark Brown	EVEDENCIA			l .	ļ	į	1											į	i				
0-16	(10YR 2/2)	GRAVELLY	SAND		į	ļ	ļ				MOIST	LOOSE	NONSTICKY	NONPLASTIC	CLEAR <2.5"	SMOOTH	NONE	NONE		1				
	(			60	0	0	0	SINGLE GRAIN											į.	1				
																				1				
				-	-	<del>                                     </del>	ļ	<b> </b>			<b> </b>	-			-		-			ļ	+		+	
				GRAVEL	COBBLES	STONES	BOULDERS	1	STRUCT	URELESS	1				1		1			İ	1		1 1	
					i	<del> </del>		1											İ	1				
16-36	Yellowish Brown		SAND		İ	1					MOIST	LOOSE	NONSTICKY	NONPLASTIC			NONE	NONE		İ	BAG	20	S-1	IT-26 = 24.0 IPH
	(10YR 5/4)			10	0	0	0	SINGLE GRAIN			1						1			1	1			
					1															1				
						İ	İ.												i	İ				
					l	1	1	1			1				1		1			1	1			
					i			4											į	i				
					ĺ	į	į												į	İ				
																				1				
																				1				
																				1				
						!	!													Į.				
					1	į	į													1				
					i	į	į												į	i				
					ĺ	į	į												į	İ				
					l	į	į													1				
					i	į	į												į	i				
						<del> </del>	<del> </del>									-				<del> </del>			_	
					l	1	1													1				
					l	į	į .	1			1	1				l			1	1	1	l	1 1	
					I	1	1												1	1				
					1	}	1												1	1				
					1	}	1												1	1				
					i	ļ — —	ļ —					-					-			1	+-			
					l	į	į	1			1	1								1	1	l	1 1	
						†	!	1			1	1								1	1	l	1 1	
							İ												İ	1				
					l	1	1	1			1				1		1			1	1			
					İ	İ	İ	1			1	1								1	1	l	1 1	
				1		-	1	<b>.</b>			<b> </b>	1	1	1	1		<del> </del>			1	+	-	1	
						1	1	1			1	1								1	1	l	1 1	
				1		<del>                                     </del>	ļ	1			1	1								1	1	l	1 1	
						ļ	İ																	
					1															1				
					l .	1	1													1				
					[	1	1												1	1				
П						_	1										1			1	1		1 T	
				<u> </u>	1	-	1	1			1	1								1	1	l	1 1	
					1	1	1	1			1	1							İ	1	1	l	1 1	
						1	1	1			1	1								1	1	l	1 1	
					1	1	1						1			!			1	1			1	



Soil Profile Pit: <u>SPP-127</u>
Page <u>1</u> of <u>1</u>

-																								
Project:	Old Mill Road and	I Park Hemion Road VI	lage of Suffern, Rock	land County NV								Project No.: Client:	2803-99-005E Treetop Development	110										
Surface Ele		315.0	Date Started:	iana County N1			10/25/21		C	water Data			Depth Development	, LLC		El.					C	vater Com	to	
Termination	Depth (ft):	4.0	Date Completed:		-	1	10/25/21		Groundy	water Data			(ft)			(ft)					Groundw	vater Comi	ments	
Proposed Le Excavation	ocation:	SWM		Logged by:			Scardigno		Seepage				NE NE			-								
/ Test	Visual Observation			Contractor:			roperty Managem SG Backhoe	ient	Groundwater				NE NE											
Method:				Rig Type:		30 310	J SG Backhoe		Mottling													1		
	COLOR								STRUCTURE		WATER		CONSISTENCY		BOUN	IDARY	ROO			MOTTLING			SAMPLING	LAB RESULTS
DEPTH (IN)	COLOR	SOIL	TEXTURE		COARSE FRA	AGMENTS (%)		Shape	Grade	Size	CONTENT	Resistance to	Stickiness	Plasticity	Distinctness	Topography	ROO	115	Quantity	Size	Contrast	Туре	Depth No.	LAB RESULTS
												Rupture	Ottokinoss	- nationy								.,,,,	(in)	
				GRAVEL	COBBLES	STONES	BOULDERS		STRUCT	TURELESS								-		1				
	Very Dark Brown	EXTREMELY			1	1	1											1			İ			
0-12	(10YR 2/2)	GRAVELLY	SAND	60	0	0	0	SINGLE GRAIN			MOIST	LOOSE	NONSTICKY	NONPLASTIC	CLEAR <2.5"	SMOOTH	NONE	1	NONE					
				60	U	U	U	SINGLE GRAIN										İ						
						1												<u> </u>		i				
				GRAVEL	COBBLES	STONES	BOULDERS		STRUCT	TURELESS											1	1		
	Dark Yellowish			<b>—</b>	1	1	1	1										1			į	1		
12-48	Brown		SAND			1					MOIST	LOOSE	NONSTICKY	NONPLASTIC	CLEAR <2.5"	SMOOTH	NONE	-	NONE	1		BAG	30 S-1	IT-27 = 24.0 IPH
	(10YR 4/4)			10	0	0	0	SINGLE GRAIN										1		İ				
					ļ	1	ļ											!		ļ	ļ			
					i .	<del> </del>	<del> </del>	-										İ			į	1		
																		1						
					1	1	1											İ			İ			
																		1						
					1	1	1											<del>                                     </del>		!	ļ			
					į	1	į											İ						
						1														İ	İ			
						1												1		1				
						1	1											<del> </del>		ļ — —	-			
					Ì	1	Ì											-		1				
					1	İ	1											1		İ				
																		1						
						1												İ			İ			
					<del> </del>	1	<del> </del>											<del> </del>		-	-	1		
																					1			
						1	1	1													1	1		
					1	1	1											1		-	į	1		
																		1			1			
																					ĺ			
					1	1	1											1			į			
					!	!	!	1										1			1			
						1															1			
						1												1			1			
					İ	1	İ											1						
				-	1	1	1	4																
					1	1	1											1			1	1		
						1												1			1			

Additional Remarks: Fill encountered between 0 and 48 inches. Terminated at approximately four feet below the ground surface.



#### SOIL PROFILE PIT LOG

Soil Profile Pit: <u>SPP-128</u>
Page <u>1</u> of <u>1</u>

	Proposed Industrial												2803-99-005E												
			lage of Suffern, Rock	land County NY									Treetop Development	t, LLC											
Surface Elev		312.5	Date Started:				0/20/21		Groundy	water Data			Depth			El.					Groundw	ater Comn	nents		
Termination		10.0	Date Completed:				0/20/21				-		(ft) 6.5		1	(ft) 306.0			1						
Proposed Lo Excavation	ocation:	SWM		Logged by:			Scardigno		Seepage		-		6.5		-	306.0			4						
/ Test	Visual Observation			Contractor:			operty Managem		Groundwater						-				Light gray (10 YR	7/1) mottling 42"	- 78"				
Method:				Rig Type:		JD 310	SG Backhoe		Mottling				3.5			309.0									
DEPTH (IN)	COLOR	SOIL	TEXTURE		COARSE FRA	OMENTS (V)			STRUCTURE		WATER		CONSISTENCY		BOUI	NDARY	ROOT	TS		MOTTLING			SAMPLING	•	LAB RESULTS
DEF III (IN)	OGEGIK	JOIL	TEXTORE		COARSETRA	COMERTS (///)		Shape	Grade	Size	CONTENT	Resistance to Rupture	Stickiness	Plasticity	Distinctness	Topography	NOC.		Quantity	Size	Contrast	Туре	Depth (in)	No.	LAB RESULTS
				GRAVEL	COBBLES	STONES	BOULDERS													İ					
0-12	Very Dark Brown (10YR 2/2)		LOAM	0	0	0	0	SUBANGULAR BLOCKY	WEAK	FINE	MOIST	FRIABLE	NONSTICKY	NONPLASTIC	CLEAR <2.5"	SMOOTH	MNY (>20% MAX)	FINE	NONE						
				GRAVEL	COBBLES	STONES	BOULDERS		STRUCT	URELESS															-
12-42	Dark Brown (7.5YR 3/3)	GRAVELLY	SAND	15	5	0	0	SINGLE GRAIN			MOIST	LOOSE	NONSTICKY	NONPLASTIC	CLEAR <2.5"	SMOOTH	NONE		NONE			BAG	30	S-1	IT-28 = 24.0 IPH
				GRAVEL	COBBLES	STONES	BOULDERS																		
42-54	Olive Brown (2.5Y 4/3)		LOAM	0	0	0	0	SUBANGULAR BLOCKY	MODERATE	VERY FINE	MOIST	FRIABLE	NONSTICKY	NONPLASTIC	CLEAR <2.5"	SMOOTH	NONE		FEW (5% MAX)	FINE <5MM	FAINT	BAG	50	S-2	
				GRAVEL	COBBLES	STONES	BOULDERS		STRUCT	URELESS															
54-78	Dark Brown (10YR 3/3)	GRAVELLY	SAND	15	10	0	0	SINGLE GRAIN			MOIST	LOOSE	NONSTICKY	NONPLASTIC	CLEAR <2.5"	SMOOTH	NONE		FEW (5% MAX)	FINE <5MM	FAINT	BAG	60	S-3	
				GRAVEL	COBBLES	STONES	BOULDERS		STRUCT	URELESS															
78-120	Dark Brown (10YR 3/3)	GRAVELLY	SAND	15	10	0	0	SINGLE GRAIN			WET	LOOSE	NONSTICKY	NONPLASTIC			NONE		NONE			BAG	90	S-4	
																									· · · · · ·
											-					!									
								-																	
					!	!	!	1								!				!	!				

Additional Remarks: Refusal due to wet cave-in at approximately four feet below the ground surface.



#### SOIL PROFILE PIT LOG

Soil Profile Pit: <u>SPP-129</u>
Page <u>1</u> of <u>1</u>

Project: Proposed Industrial Park
Location: Old Mill Road and Hemion Road, Village of Sulfern, Rockland County NY
Surface Elevation (ft): 308.0 Date Started:
Termination Depth (ft): 7.5 Date Completed: Project No.: 2803-99-005E Treetop Development, LLC Client: 10/20/21 308.0 7.5 SWM Groundwater Comments Groundwater Data (ft) (ft) Proposed Location:
Excavation
/ Test Visual Observation
Method: Logged by: Contractor: Neighbors Property Management Groundwater JD 310 SG Backhoe Rig Type: Mottling STRUCTURE SAMPLING WATER CONTENT DEPTH (IN) COLOR SOIL TEXTURE COARSE FRAGMENTS (%) ROOTS LAB RESULTS Type Depth (in) Resistance to Rupture Grade Size Stickiness Plasticity Distinctness Topography Quantity Size GRAVEL COBBLES STONES BOULDERS Very Dark Brown (10YR 2/2) 0-12 LOAM MOIST FRIABLE NONSTICKY NONPLASTIC CLEAR <2.5" FEW (5% MAX) FINE NONE SUBANGULAR BLOCKY WEAK FINE STRUCTURELESS GRAVEL COBBLES STONES BOULDERS 12-90 Brown (10YR 4/3) GRAVELLY MOIST LOOSE NONSTICKY NONPLASTIC NONE NONE BAG 50 S-1 IT-29 = 24.0 IPH 20 SINGLE GRAIN

Additional Remarks: Concrete pipe encountered at 48 inches. Refusal due to wet cave-in at approximately 7.5 feet below the ground surface.

# NRCS - USDA Custom Soil Resource Report for Rockland County, New York



Natural Resources Conservation Service A product of the National Cooperative Soil Survey, a joint effort of the United States Department of Agriculture and other Federal agencies, State agencies including the Agricultural Experiment Stations, and local participants

# Custom Soil Resource Report for Rockland County, New York



# **Preface**

Soil surveys contain information that affects land use planning in survey areas. They highlight soil limitations that affect various land uses and provide information about the properties of the soils in the survey areas. Soil surveys are designed for many different users, including farmers, ranchers, foresters, agronomists, urban planners, community officials, engineers, developers, builders, and home buyers. Also, conservationists, teachers, students, and specialists in recreation, waste disposal, and pollution control can use the surveys to help them understand, protect, or enhance the environment.

Various land use regulations of Federal, State, and local governments may impose special restrictions on land use or land treatment. Soil surveys identify soil properties that are used in making various land use or land treatment decisions. The information is intended to help the land users identify and reduce the effects of soil limitations on various land uses. The landowner or user is responsible for identifying and complying with existing laws and regulations.

Although soil survey information can be used for general farm, local, and wider area planning, onsite investigation is needed to supplement this information in some cases. Examples include soil quality assessments (http://www.nrcs.usda.gov/wps/portal/nrcs/main/soils/health/) and certain conservation and engineering applications. For more detailed information, contact your local USDA Service Center (https://offices.sc.egov.usda.gov/locator/app?agency=nrcs) or your NRCS State Soil Scientist (http://www.nrcs.usda.gov/wps/portal/nrcs/detail/soils/contactus/?cid=nrcs142p2 053951).

Great differences in soil properties can occur within short distances. Some soils are seasonally wet or subject to flooding. Some are too unstable to be used as a foundation for buildings or roads. Clayey or wet soils are poorly suited to use as septic tank absorption fields. A high water table makes a soil poorly suited to basements or underground installations.

The National Cooperative Soil Survey is a joint effort of the United States Department of Agriculture and other Federal agencies, State agencies including the Agricultural Experiment Stations, and local agencies. The Natural Resources Conservation Service (NRCS) has leadership for the Federal part of the National Cooperative Soil Survey.

Information about soils is updated periodically. Updated information is available through the NRCS Web Soil Survey, the site for official soil survey information.

The U.S. Department of Agriculture (USDA) prohibits discrimination in all its programs and activities on the basis of race, color, national origin, age, disability, and where applicable, sex, marital status, familial status, parental status, religion, sexual orientation, genetic information, political beliefs, reprisal, or because all or a part of an individual's income is derived from any public assistance program. (Not all prohibited bases apply to all programs.) Persons with disabilities who require

alternative means for communication of program information (Braille, large print, audiotape, etc.) should contact USDA's TARGET Center at (202) 720-2600 (voice and TDD). To file a complaint of discrimination, write to USDA, Director, Office of Civil Rights, 1400 Independence Avenue, S.W., Washington, D.C. 20250-9410 or call (800) 795-3272 (voice) or (202) 720-6382 (TDD). USDA is an equal opportunity provider and employer.

# **Contents**

Preface	2
How Soil Surveys Are Made	
Soil Map	8
Soil Map	9
Legend	10
Map Unit Legend	
Map Unit Descriptions	
Rockland County, New York	
HoD—Holyoke-Rock outcrop complex, hilly	13
Pt—Pits, gravel	14
Us—Udorthents, smoothed	15
Ux—Urban land	17
W—Water	18
WeB—Wethersfield gravelly silt loam, 3 to 8 percent slopes	18
WeD—Wethersfield gravelly silt loam, 15 to 25 percent slope s	19
References	

# **How Soil Surveys Are Made**

Soil surveys are made to provide information about the soils and miscellaneous areas in a specific area. They include a description of the soils and miscellaneous areas and their location on the landscape and tables that show soil properties and limitations affecting various uses. Soil scientists observed the steepness, length, and shape of the slopes; the general pattern of drainage; the kinds of crops and native plants; and the kinds of bedrock. They observed and described many soil profiles. A soil profile is the sequence of natural layers, or horizons, in a soil. The profile extends from the surface down into the unconsolidated material in which the soil formed or from the surface down to bedrock. The unconsolidated material is devoid of roots and other living organisms and has not been changed by other biological activity.

Currently, soils are mapped according to the boundaries of major land resource areas (MLRAs). MLRAs are geographically associated land resource units that share common characteristics related to physiography, geology, climate, water resources, soils, biological resources, and land uses (USDA, 2006). Soil survey areas typically consist of parts of one or more MLRA.

The soils and miscellaneous areas in a survey area occur in an orderly pattern that is related to the geology, landforms, relief, climate, and natural vegetation of the area. Each kind of soil and miscellaneous area is associated with a particular kind of landform or with a segment of the landform. By observing the soils and miscellaneous areas in the survey area and relating their position to specific segments of the landform, a soil scientist develops a concept, or model, of how they were formed. Thus, during mapping, this model enables the soil scientist to predict with a considerable degree of accuracy the kind of soil or miscellaneous area at a specific location on the landscape.

Commonly, individual soils on the landscape merge into one another as their characteristics gradually change. To construct an accurate soil map, however, soil scientists must determine the boundaries between the soils. They can observe only a limited number of soil profiles. Nevertheless, these observations, supplemented by an understanding of the soil-vegetation-landscape relationship, are sufficient to verify predictions of the kinds of soil in an area and to determine the boundaries.

Soil scientists recorded the characteristics of the soil profiles that they studied. They noted soil color, texture, size and shape of soil aggregates, kind and amount of rock fragments, distribution of plant roots, reaction, and other features that enable them to identify soils. After describing the soils in the survey area and determining their properties, the soil scientists assigned the soils to taxonomic classes (units). Taxonomic classes are concepts. Each taxonomic class has a set of soil characteristics with precisely defined limits. The classes are used as a basis for comparison to classify soils systematically. Soil taxonomy, the system of taxonomic classification used in the United States, is based mainly on the kind and character of soil properties and the arrangement of horizons within the profile. After the soil

scientists classified and named the soils in the survey area, they compared the individual soils with similar soils in the same taxonomic class in other areas so that they could confirm data and assemble additional data based on experience and research.

The objective of soil mapping is not to delineate pure map unit components; the objective is to separate the landscape into landforms or landform segments that have similar use and management requirements. Each map unit is defined by a unique combination of soil components and/or miscellaneous areas in predictable proportions. Some components may be highly contrasting to the other components of the map unit. The presence of minor components in a map unit in no way diminishes the usefulness or accuracy of the data. The delineation of such landforms and landform segments on the map provides sufficient information for the development of resource plans. If intensive use of small areas is planned, onsite investigation is needed to define and locate the soils and miscellaneous areas.

Soil scientists make many field observations in the process of producing a soil map. The frequency of observation is dependent upon several factors, including scale of mapping, intensity of mapping, design of map units, complexity of the landscape, and experience of the soil scientist. Observations are made to test and refine the soil-landscape model and predictions and to verify the classification of the soils at specific locations. Once the soil-landscape model is refined, a significantly smaller number of measurements of individual soil properties are made and recorded. These measurements may include field measurements, such as those for color, depth to bedrock, and texture, and laboratory measurements, such as those for content of sand, silt, clay, salt, and other components. Properties of each soil typically vary from one point to another across the landscape.

Observations for map unit components are aggregated to develop ranges of characteristics for the components. The aggregated values are presented. Direct measurements do not exist for every property presented for every map unit component. Values for some properties are estimated from combinations of other properties.

While a soil survey is in progress, samples of some of the soils in the area generally are collected for laboratory analyses and for engineering tests. Soil scientists interpret the data from these analyses and tests as well as the field-observed characteristics and the soil properties to determine the expected behavior of the soils under different uses. Interpretations for all of the soils are field tested through observation of the soils in different uses and under different levels of management. Some interpretations are modified to fit local conditions, and some new interpretations are developed to meet local needs. Data are assembled from other sources, such as research information, production records, and field experience of specialists. For example, data on crop yields under defined levels of management are assembled from farm records and from field or plot experiments on the same kinds of soil.

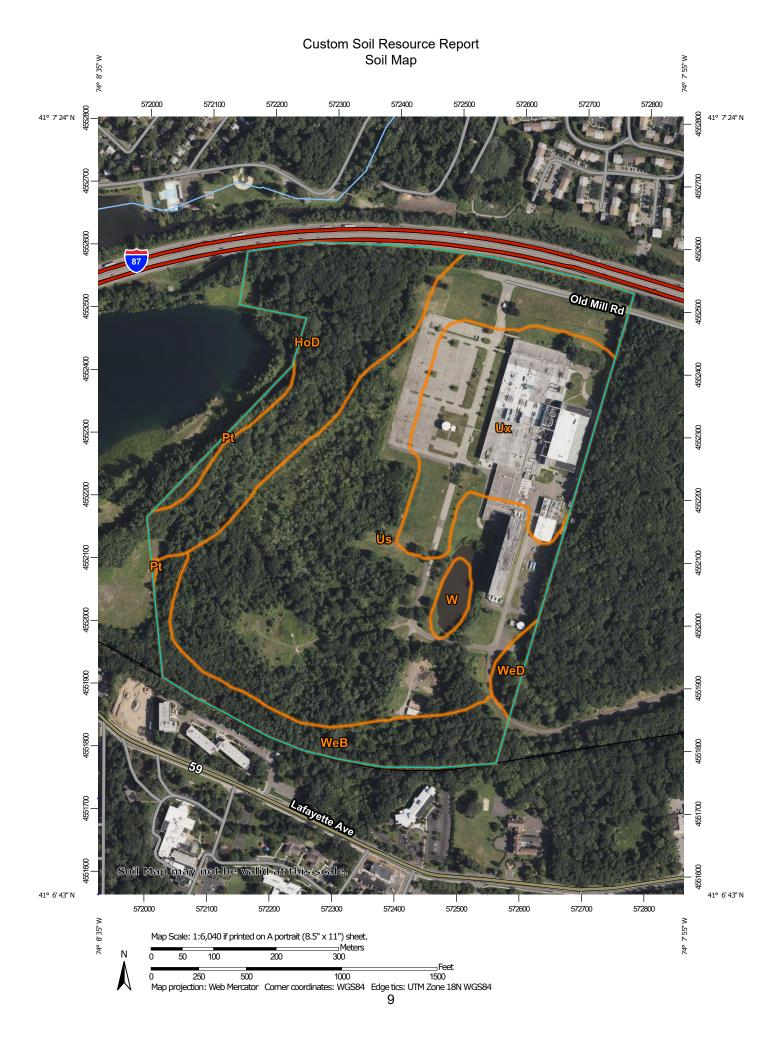
Predictions about soil behavior are based not only on soil properties but also on such variables as climate and biological activity. Soil conditions are predictable over long periods of time, but they are not predictable from year to year. For example, soil scientists can predict with a fairly high degree of accuracy that a given soil will have a high water table within certain depths in most years, but they cannot predict that a high water table will always be at a specific level in the soil on a specific date.

After soil scientists located and identified the significant natural bodies of soil in the survey area, they drew the boundaries of these bodies on aerial photographs and

identified each as a specific map unit. Aerial photographs show trees, buildings, fields, roads, and rivers, all of which help in locating boundaries accurately.

# Soil Map

The soil map section includes the soil map for the defined area of interest, a list of soil map units on the map and extent of each map unit, and cartographic symbols displayed on the map. Also presented are various metadata about data used to produce the map, and a description of each soil map unit.



#### MAP LEGEND

#### Area of Interest (AOI)

Area of Interest (AOI)

#### Soils

Soil Map Unit Polygons

Soil Map Unit Lines

Soil Map Unit Points

#### **Special Point Features**

ဖ

Blowout

Borrow Pit

Clay Spot

Gravel Pit

**Closed Depression** 

Gravelly Spot

Landfill Lava Flow

Marsh or swamp

Mine or Quarry

Miscellaneous Water Perennial Water

Rock Outcrop

Saline Spot

Sandy Spot

Severely Eroded Spot

Sinkhole

Sodic Spot

Slide or Slip

Spoil Area



Stony Spot



Very Stony Spot



Wet Spot Other



Special Line Features

#### Water Features

Streams and Canals

#### Transportation

---

Rails

Interstate Highways

**US Routes** 

Major Roads

00

Local Roads

#### Background

Aerial Photography

#### MAP INFORMATION

The soil surveys that comprise your AOI were mapped at 1:24.000.

Warning: Soil Map may not be valid at this scale.

Enlargement of maps beyond the scale of mapping can cause misunderstanding of the detail of mapping and accuracy of soil line placement. The maps do not show the small areas of contrasting soils that could have been shown at a more detailed scale.

Please rely on the bar scale on each map sheet for map measurements.

Source of Map: Natural Resources Conservation Service

Web Soil Survey URL: Coordinate System: Web Mercator (EPSG:3857)

Maps from the Web Soil Survey are based on the Web Mercator projection, which preserves direction and shape but distorts distance and area. A projection that preserves area, such as the Albers equal-area conic projection, should be used if more accurate calculations of distance or area are required.

This product is generated from the USDA-NRCS certified data as of the version date(s) listed below.

Soil Survey Area: Rockland County, New York Survey Area Data: Version 19, Sep 1, 2021

Soil map units are labeled (as space allows) for map scales 1:50.000 or larger.

Date(s) aerial images were photographed: Apr 13, 2021—Sep 14. 2021

The orthophoto or other base map on which the soil lines were compiled and digitized probably differs from the background imagery displayed on these maps. As a result, some minor shifting of map unit boundaries may be evident.

# Map Unit Legend

Map Unit Symbol	Map Unit Name	Acres in AOI	Percent of AOI	
HoD	Holyoke-Rock outcrop complex, hilly	20.2	17.79	
Pt Pits, gravel		1.4	1.2%	
Us	Udorthents, smoothed	58.8	51.5%	
Ux	Urban land	21.5	18.8%	
W	Water	1.3	1.2%	
WeB	Wethersfield gravelly silt loam, 3 to 8 percent slopes	9.8	8.6%	
WeD	Wethersfield gravelly silt loam, 15 to 25 percent slope s	1.2	1.1%	
Totals for Area of Interest		114.2	100.0%	

# **Map Unit Descriptions**

The map units delineated on the detailed soil maps in a soil survey represent the soils or miscellaneous areas in the survey area. The map unit descriptions, along with the maps, can be used to determine the composition and properties of a unit.

A map unit delineation on a soil map represents an area dominated by one or more major kinds of soil or miscellaneous areas. A map unit is identified and named according to the taxonomic classification of the dominant soils. Within a taxonomic class there are precisely defined limits for the properties of the soils. On the landscape, however, the soils are natural phenomena, and they have the characteristic variability of all natural phenomena. Thus, the range of some observed properties may extend beyond the limits defined for a taxonomic class. Areas of soils of a single taxonomic class rarely, if ever, can be mapped without including areas of other taxonomic classes. Consequently, every map unit is made up of the soils or miscellaneous areas for which it is named and some minor components that belong to taxonomic classes other than those of the major soils.

Most minor soils have properties similar to those of the dominant soil or soils in the map unit, and thus they do not affect use and management. These are called noncontrasting, or similar, components. They may or may not be mentioned in a particular map unit description. Other minor components, however, have properties and behavioral characteristics divergent enough to affect use or to require different management. These are called contrasting, or dissimilar, components. They generally are in small areas and could not be mapped separately because of the scale used. Some small areas of strongly contrasting soils or miscellaneous areas are identified by a special symbol on the maps. If included in the database for a given area, the contrasting minor components are identified in the map unit descriptions along with some characteristics of each. A few areas of minor components may not have been observed, and consequently they are not mentioned in the descriptions, especially where the pattern was so complex that it

was impractical to make enough observations to identify all the soils and miscellaneous areas on the landscape.

The presence of minor components in a map unit in no way diminishes the usefulness or accuracy of the data. The objective of mapping is not to delineate pure taxonomic classes but rather to separate the landscape into landforms or landform segments that have similar use and management requirements. The delineation of such segments on the map provides sufficient information for the development of resource plans. If intensive use of small areas is planned, however, onsite investigation is needed to define and locate the soils and miscellaneous areas.

An identifying symbol precedes the map unit name in the map unit descriptions. Each description includes general facts about the unit and gives important soil properties and qualities.

Soils that have profiles that are almost alike make up a *soil series*. Except for differences in texture of the surface layer, all the soils of a series have major horizons that are similar in composition, thickness, and arrangement.

Soils of one series can differ in texture of the surface layer, slope, stoniness, salinity, degree of erosion, and other characteristics that affect their use. On the basis of such differences, a soil series is divided into *soil phases*. Most of the areas shown on the detailed soil maps are phases of soil series. The name of a soil phase commonly indicates a feature that affects use or management. For example, Alpha silt loam, 0 to 2 percent slopes, is a phase of the Alpha series.

Some map units are made up of two or more major soils or miscellaneous areas. These map units are complexes, associations, or undifferentiated groups.

A *complex* consists of two or more soils or miscellaneous areas in such an intricate pattern or in such small areas that they cannot be shown separately on the maps. The pattern and proportion of the soils or miscellaneous areas are somewhat similar in all areas. Alpha-Beta complex, 0 to 6 percent slopes, is an example.

An *association* is made up of two or more geographically associated soils or miscellaneous areas that are shown as one unit on the maps. Because of present or anticipated uses of the map units in the survey area, it was not considered practical or necessary to map the soils or miscellaneous areas separately. The pattern and relative proportion of the soils or miscellaneous areas are somewhat similar. Alpha-Beta association, 0 to 2 percent slopes, is an example.

An *undifferentiated group* is made up of two or more soils or miscellaneous areas that could be mapped individually but are mapped as one unit because similar interpretations can be made for use and management. The pattern and proportion of the soils or miscellaneous areas in a mapped area are not uniform. An area can be made up of only one of the major soils or miscellaneous areas, or it can be made up of all of them. Alpha and Beta soils, 0 to 2 percent slopes, is an example.

Some surveys include *miscellaneous areas*. Such areas have little or no soil material and support little or no vegetation. Rock outcrop is an example.

#### **Rockland County, New York**

#### HoD—Holyoke-Rock outcrop complex, hilly

#### **Map Unit Setting**

National map unit symbol: 9v4q

Elevation: 0 to 740 feet

Mean annual precipitation: 47 to 50 inches Mean annual air temperature: 48 to 52 degrees F

Frost-free period: 135 to 215 days

Farmland classification: Not prime farmland

#### **Map Unit Composition**

Holyoke and similar soils: 55 percent

Rock outcrop: 20 percent Minor components: 25 percent

Estimates are based on observations, descriptions, and transects of the mapunit.

#### **Description of Holyoke**

#### Setting

Landform: Ridges, hills

Landform position (two-dimensional): Backslope Landform position (three-dimensional): Side slope

Down-slope shape: Convex Across-slope shape: Convex Parent material: Loamy till

#### Typical profile

Oi - 0 to 2 inches: slightly decomposed plant material

H1 - 2 to 6 inches: silt loam H2 - 6 to 18 inches: silt loam

H3 - 18 to 28 inches: unweathered bedrock

#### **Properties and qualities**

Slope: 10 to 30 percent

Surface area covered with cobbles, stones or boulders: 1.6 percent

Depth to restrictive feature: 10 to 20 inches to lithic bedrock

Drainage class: Well drained

Capacity of the most limiting layer to transmit water (Ksat): Very low to moderately

high (0.00 to 0.20 in/hr)

Depth to water table: More than 80 inches

Frequency of flooding: None Frequency of ponding: None

Available water supply, 0 to 60 inches: Low (about 3.4 inches)

#### Interpretive groups

Land capability classification (irrigated): None specified

Land capability classification (nonirrigated): 7s

Hydrologic Soil Group: D

Ecological site: F145XY011CT - Well Drained Shallow Till Uplands

Hydric soil rating: No

#### **Description of Rock Outcrop**

#### **Typical profile**

H1 - 0 to 60 inches: unweathered bedrock

#### **Properties and qualities**

Slope: 10 to 30 percent

Depth to restrictive feature: 0 inches to lithic bedrock

Capacity of the most limiting layer to transmit water (Ksat): Very low to moderately

high (0.00 to 0.20 in/hr)

#### Interpretive groups

Land capability classification (irrigated): None specified

Land capability classification (nonirrigated): 7s

Hydric soil rating: Unranked

#### **Minor Components**

#### Charlton

Percent of map unit: 10 percent

Hydric soil rating: No

#### Chatfield

Percent of map unit: 10 percent

Hydric soil rating: No

#### Watchaug

Percent of map unit: 5 percent

Hydric soil rating: No

#### Pt—Pits, gravel

#### Map Unit Setting

National map unit symbol: 9v50

Mean annual precipitation: 47 to 50 inches Mean annual air temperature: 48 to 52 degrees F

Frost-free period: 135 to 215 days

Farmland classification: Not prime farmland

#### **Map Unit Composition**

Pits, gravel: 80 percent

Minor components: 20 percent

Estimates are based on observations, descriptions, and transects of the mapunit.

#### **Description of Pits, Gravel**

#### **Typical profile**

H1 - 0 to 6 inches: very gravelly sand

H2 - 6 to 60 inches: very gravelly coarse sand

#### Interpretive groups

Land capability classification (irrigated): None specified

Land capability classification (nonirrigated): 8s

Hydric soil rating: Unranked

#### **Minor Components**

#### Riverhead

Percent of map unit: 5 percent

Hydric soil rating: No

#### **Udorthents**

Percent of map unit: 5 percent

Hydric soil rating: No

#### Hinckley

Percent of map unit: 5 percent

Hydric soil rating: No

#### Fredon

Percent of map unit: 4 percent

Landform: Depressions Hydric soil rating: Yes

#### Water

Percent of map unit: 1 percent Hydric soil rating: Unranked

#### Us—Udorthents, smoothed

#### **Map Unit Setting**

National map unit symbol: 9v5d

Elevation: 0 to 890 feet

Mean annual precipitation: 47 to 50 inches Mean annual air temperature: 48 to 52 degrees F

Frost-free period: 135 to 215 days

Farmland classification: Not prime farmland

#### **Map Unit Composition**

Udorthents, smoothed, and similar soils: 80 percent

Minor components: 20 percent

Estimates are based on observations, descriptions, and transects of the mapunit.

#### **Description of Udorthents, Smoothed**

#### Typical profile

H1 - 0 to 20 inches: channery loam
H2 - 20 to 70 inches: very gravelly loam

#### **Properties and qualities**

Slope: 0 to 8 percent

Depth to restrictive feature: More than 80 inches

Drainage class: Somewhat excessively drained

Capacity of the most limiting layer to transmit water (Ksat): Moderately low to high

(0.06 to 5.95 in/hr)

Depth to water table: About 36 to 72 inches

Frequency of flooding: None Frequency of ponding: None

Calcium carbonate, maximum content: 15 percent

Available water supply, 0 to 60 inches: Low (about 5.4 inches)

#### Interpretive groups

Land capability classification (irrigated): None specified

Land capability classification (nonirrigated): 6s

Hydrologic Soil Group: A Hydric soil rating: No

#### **Minor Components**

#### Udorthents, wet substratum

Percent of map unit: 5 percent Hydric soil rating: No

#### **Urban land**

Percent of map unit: 4 percent Hydric soil rating: Unranked

#### Alden

Percent of map unit: 2 percent Landform: Depressions Hydric soil rating: Yes

#### Wallington

Percent of map unit: 2 percent Hydric soil rating: No

#### Wethersfield

Percent of map unit: 2 percent Hydric soil rating: No

#### Riverhead

Percent of map unit: 2 percent Hydric soil rating: No

#### Hollis

Percent of map unit: 2 percent Hydric soil rating: No

#### **Rock outcrop**

Percent of map unit: 1 percent Hydric soil rating: Unranked

#### Ux-Urban land

#### **Map Unit Setting**

National map unit symbol: 9v5g

Mean annual precipitation: 47 to 50 inches Mean annual air temperature: 48 to 52 degrees F

Frost-free period: 135 to 215 days

Farmland classification: Not prime farmland

#### **Map Unit Composition**

Urban land: 75 percent

Minor components: 25 percent

Estimates are based on observations, descriptions, and transects of the mapunit.

#### **Description of Urban Land**

#### Typical profile

H1 - 0 to 6 inches: variable

#### Interpretive groups

Land capability classification (irrigated): None specified

Land capability classification (nonirrigated): 8s

Hydric soil rating: Unranked

#### **Minor Components**

#### Riverhead

Percent of map unit: 5 percent

Hydric soil rating: No

#### **Yalesville**

Percent of map unit: 5 percent

Hydric soil rating: No

#### Holyoke

Percent of map unit: 5 percent

Hydric soil rating: No

#### **Udorthents**

Percent of map unit: 5 percent

Hydric soil rating: No

#### Udorthents, wet substratum

Percent of map unit: 5 percent

Hydric soil rating: No

#### W-Water

#### **Map Unit Setting**

National map unit symbol: 9v5s

Mean annual precipitation: 47 to 50 inches Mean annual air temperature: 48 to 52 degrees F

Frost-free period: 135 to 215 days

Farmland classification: Not prime farmland

#### **Map Unit Composition**

Water: 100 percent

Estimates are based on observations, descriptions, and transects of the mapunit.

#### WeB—Wethersfield gravelly silt loam, 3 to 8 percent slopes

#### Map Unit Setting

National map unit symbol: 9v5l Elevation: 30 to 690 feet

Mean annual precipitation: 47 to 50 inches Mean annual air temperature: 48 to 52 degrees F

Frost-free period: 135 to 215 days

Farmland classification: All areas are prime farmland

#### **Map Unit Composition**

Wethersfield and similar soils: 80 percent

Minor components: 20 percent

Estimates are based on observations, descriptions, and transects of the mapunit.

#### **Description of Wethersfield**

#### Setting

Landform: Till plains, hills

Landform position (two-dimensional): Summit Landform position (three-dimensional): Crest

Down-slope shape: Convex Across-slope shape: Convex

Parent material: Loamy acid till derived mainly from reddish sandstone, shale, and

conglomerate, with some basalt

#### Typical profile

H1 - 0 to 13 inches: gravelly silt loam H2 - 13 to 22 inches: gravelly loam

H3 - 22 to 60 inches: gravelly fine sandy loam

#### **Properties and qualities**

Slope: 3 to 8 percent

Depth to restrictive feature: 20 to 38 inches to densic material

Drainage class: Well drained

Capacity of the most limiting layer to transmit water (Ksat): Moderately low to

moderately high (0.06 to 0.20 in/hr)

Depth to water table: About 18 to 30 inches

Frequency of flooding: None Frequency of ponding: None

Available water supply, 0 to 60 inches: Low (about 3.4 inches)

#### Interpretive groups

Land capability classification (irrigated): None specified

Land capability classification (nonirrigated): 2e

Hydrologic Soil Group: C

Ecological site: F145XY012CT - Well Drained Dense Till Uplands

Hydric soil rating: No

#### **Minor Components**

#### Cheshire

Percent of map unit: 5 percent

Hydric soil rating: No

#### Charlton

Percent of map unit: 5 percent

Hydric soil rating: No

#### Riverhead

Percent of map unit: 5 percent

Hydric soil rating: No

#### Wallington

Percent of map unit: 5 percent

Hydric soil rating: No

#### WeD—Wethersfield gravelly silt loam, 15 to 25 percent slope s

#### Map Unit Setting

National map unit symbol: 9v5n

Elevation: 0 to 640 feet

Mean annual precipitation: 47 to 50 inches Mean annual air temperature: 48 to 52 degrees F

Frost-free period: 135 to 215 days

Farmland classification: Not prime farmland

#### Map Unit Composition

Wethersfield and similar soils: 80 percent

Minor components: 20 percent

Estimates are based on observations, descriptions, and transects of the mapunit.

#### **Description of Wethersfield**

#### Setting

Landform: Till plains, hills

Landform position (two-dimensional): Backslope Landform position (three-dimensional): Side slope

Down-slope shape: Convex Across-slope shape: Convex

Parent material: Loamy acid till derived mainly from reddish sandstone, shale, and

conglomerate, with some basalt

#### **Typical profile**

H1 - 0 to 13 inches: gravelly silt loam H2 - 13 to 22 inches: gravelly loam

H3 - 22 to 60 inches: gravelly fine sandy loam

#### Properties and qualities

Slope: 15 to 25 percent

Depth to restrictive feature: 20 to 38 inches to densic material

Drainage class: Well drained

Capacity of the most limiting layer to transmit water (Ksat): Moderately low to

moderately high (0.06 to 0.20 in/hr) Depth to water table: About 18 to 30 inches

Frequency of flooding: None Frequency of ponding: None

Available water supply, 0 to 60 inches: Low (about 3.4 inches)

#### Interpretive groups

Land capability classification (irrigated): None specified

Land capability classification (nonirrigated): 4e

Hydrologic Soil Group: C

Ecological site: F145XY012CT - Well Drained Dense Till Uplands

Hydric soil rating: No

#### **Minor Components**

#### Riverhead

Percent of map unit: 5 percent

Hydric soil rating: No

#### Charlton

Percent of map unit: 5 percent

Hydric soil rating: No

#### Cheshire

Percent of map unit: 5 percent

Hydric soil rating: No

#### Wallington

Percent of map unit: 3 percent

Hydric soil rating: No

#### **Yalesville**

Percent of map unit: 2 percent

Hydric soil rating: No

# References

American Association of State Highway and Transportation Officials (AASHTO). 2004. Standard specifications for transportation materials and methods of sampling and testing. 24th edition.

American Society for Testing and Materials (ASTM). 2005. Standard classification of soils for engineering purposes. ASTM Standard D2487-00.

Cowardin, L.M., V. Carter, F.C. Golet, and E.T. LaRoe. 1979. Classification of wetlands and deep-water habitats of the United States. U.S. Fish and Wildlife Service FWS/OBS-79/31.

Federal Register. July 13, 1994. Changes in hydric soils of the United States.

Federal Register. September 18, 2002. Hydric soils of the United States.

Hurt, G.W., and L.M. Vasilas, editors. Version 6.0, 2006. Field indicators of hydric soils in the United States.

National Research Council. 1995. Wetlands: Characteristics and boundaries.

Soil Survey Division Staff. 1993. Soil survey manual. Soil Conservation Service. U.S. Department of Agriculture Handbook 18. http://www.nrcs.usda.gov/wps/portal/nrcs/detail/national/soils/?cid=nrcs142p2\_054262

Soil Survey Staff. 1999. Soil taxonomy: A basic system of soil classification for making and interpreting soil surveys. 2nd edition. Natural Resources Conservation Service, U.S. Department of Agriculture Handbook 436. http://www.nrcs.usda.gov/wps/portal/nrcs/detail/national/soils/?cid=nrcs142p2 053577

Soil Survey Staff. 2010. Keys to soil taxonomy. 11th edition. U.S. Department of Agriculture, Natural Resources Conservation Service. http://www.nrcs.usda.gov/wps/portal/nrcs/detail/national/soils/?cid=nrcs142p2 053580

Tiner, R.W., Jr. 1985. Wetlands of Delaware. U.S. Fish and Wildlife Service and Delaware Department of Natural Resources and Environmental Control, Wetlands Section.

United States Army Corps of Engineers, Environmental Laboratory. 1987. Corps of Engineers wetlands delineation manual. Waterways Experiment Station Technical Report Y-87-1.

United States Department of Agriculture, Natural Resources Conservation Service. National forestry manual. http://www.nrcs.usda.gov/wps/portal/nrcs/detail/soils/home/?cid=nrcs142p2 053374

United States Department of Agriculture, Natural Resources Conservation Service. National range and pasture handbook. http://www.nrcs.usda.gov/wps/portal/nrcs/detail/national/landuse/rangepasture/?cid=stelprdb1043084

United States Department of Agriculture, Natural Resources Conservation Service. National soil survey handbook, title 430-VI. http://www.nrcs.usda.gov/wps/portal/nrcs/detail/soils/scientists/?cid=nrcs142p2\_054242

United States Department of Agriculture, Natural Resources Conservation Service. 2006. Land resource regions and major land resource areas of the United States, the Caribbean, and the Pacific Basin. U.S. Department of Agriculture Handbook 296. http://www.nrcs.usda.gov/wps/portal/nrcs/detail/national/soils/?cid=nrcs142p2\_053624

United States Department of Agriculture, Soil Conservation Service. 1961. Land capability classification. U.S. Department of Agriculture Handbook 210. http://www.nrcs.usda.gov/Internet/FSE\_DOCUMENTS/nrcs142p2\_052290.pdf



Client: Treetop Development, LLC Test Hole No.: SPP-101/IT-1

Project: Proposed Warehouse Date: 10/19/2021 Location: Suffern, Rockland County, NY Weather: Sunny, 72°F

Surface Elev	ation: 310.0 f	feet	Tes	t Depth: 48"	
Reading	Water Lev Start	rel (Inches) Finish	Water Level Fall (Inches)	Time Interval (Hours)	Rate of Flow
No.	Start	1111911	, ,	` ,	(Inches/ Hour)
1	24	0	24	1	24
2	24	0	24	1	24
3	24	0	24	1	24
4	24	0	24	1	24
			,		

Client: Treetop Development, LLC Test Hole No.: SPP-102/IT-2

Project: Proposed Warehouse Date: 10/19/2021

Location: Suffern, Rockland County NY Weather: Sunny, 72°F

Surface Elev	vation: 308.0 f	feet	Tes	t Depth: 31"	
	Water Lev	el (Inches)	Water Level Fall	Time Interval	
Reading No.	Start	Finish	(Inches)	(Hours)	Rate of Flow (Inches/ Hour)
1	24	0	24	1	24
2	24	0	24	1	24
3	24	0	24	1	24
4	24	0	24	1	24
			<u> </u>		

Client: Treetop Development, LLC SPP-103/IT-3 Test Hole No.:

**Project: Proposed Warehouse** Date: 10/19/2021 Location: Suffern, Rockland County NY Weather: Sunny, 72°F

<b>Surface Elevation:</b>	306.0 feet	Tes	t Depth:	36"

Surface Elev	urface Elevation: 306.0 feet		Test	_	
Reading No.	Water Lev Start	rel (Inches) Finish	Water Level Fall (Inches)	Time Interval (Hours)	Rate of Flow (Inches/ Hour)
1	24	0	24	1	24
2	24	0	24	1	24
3	24	0	24	1	24
4	24	0	24	1	24

Client: Treetop Development, LLC Test Hole No.: SPP-104/IT-4

Project: Proposed Warehouse Date: 10/19/2021 Location: Suffern, Rockland County NY Weather: Sunny, 72°F

<b>Surface Elevation:</b>	307.0 feet		Tes	t Depth:	36"

Bulluce Elev	ution: com	1000	1000 200000					
Reading No.	Water Lev Start	vel (Inches) Finish	Water Level Fall (Inches)	Time Interval (Hours)	Rate of Flow (Inches/ Hour)			
1	24	8	16	1	16			
2	24	10	14	1	14			
3	24	10	14	1	14			
4	24	12	12	1	12			

Client: Treetop Development, LLC Test Hole No.: SPP-105/IT-5

Project: Proposed Warehouse Date: 10/19/2021

Location: Suffern, Rockland County NY Weather: Sunny, 72°F

Surface Elevation: 307.0 feet	Test Depth:	50"	
Water Level (Inches)			

Surface Elev	auon. 307.0	1661	168		
Reading No.	Water Lev Start	vel (Inches) Finish	Water Level Fall (Inches)	Time Interval (Hours)	Rate of Flow (Inches/ Hour)
1	24	10	14	1	14
2	24	11	13	1	13
3	24	12	12	1	12
4	24	12	12	1	12
	<u> </u>	<u> </u>	<u> </u>		

Client: Treetop Development, LLC SPP-106/IT-6 Test Hole No.:

**Project: Proposed Warehouse** Date: 10/19/2021 Location: Suffern, Rockland County NY Weather: Sunny, 72°F

Surface Elev	ation: 306.0	feet	Test Depth: 42"						
Reading		vel (Inches)	Water Level Fall	Time Interval	Rate of Flow				
No.	Start	Finish	(Inches)	(Hours)	(Inches/ Hour)				
1	24	6	18	1	18				
2	24	5	19	1	19				
3	24	6	18	1	18				
4	24	6	18	1	18				

Client: Treetop Development, LLC Test Hole No.: SPP-107/IT-7

Project: Proposed Warehouse Date: 10/20/2021 Location: Suffern, Rockland County NY Weather: Sunny, 72°F

Project No.: 2803-99-005E Project Manager: F. Van Cleve

Surface Elevation: 304.0 feet Test Depth: 10"

Surface Elevation: 304.0 feet		Test Depth: 10"			
Reading No.	Water Lev Start	vel (Inches) Finish	Water Level Fall (Inches)	Time Interval (Hours)	Rate of Flow (Inches/ Hour)
1	24	13	11	1	11
2	24	15	9	1	9
3	24	16	8	1	8
4	24	16	8	1	8

Client: Treetop Development, LLC Test Hole No.: SPP-108/IT-8

Project: Proposed Warehouse Date: 10/20/2021

Location: Suffern, Rockland County NY Weather: Sunny, 72°F

Surface Elevation: 302.0 feet		Test Depth: 24"			
	Water Level (Inches)		Water Level Fall	Time Interval	
Reading No.	Start	Finish	(Inches)	(Hours)	Rate of Flow (Inches/ Hour)
1	24	19	5	1	5
2	24	19	5	1	5
3	24	19	5	1	5
4	24	19	5	1	5
		<u> </u>			

Client: Treetop Development, LLC Test Hole No.: SPP-109/IT-9

Project: Proposed Warehouse Date: 10/20/2021

Location: Suffern, Rockland County NY Weather: Sunny, 72°F

Surface Elev	vation: 30	2.5 feet	Test Depth: 24"		
Dooding	Water Level (Inches)		Water Level Fall	Time Interval	Rate of Flow
Reading No.	Start	Finish	(Inches)	(Hours)	(Inches/ Hour)
1	24	16	8	1	8
2	24	16	8	1	8
3	24	16	8	1	8
4	24	16	8	1	8
			1	ı	1

Client: Treetop Development, LLC Test Hole No.: SPP-110/IT-10

Project: Proposed Warehouse Date: 10/20/2021

Location: Suffern, Rockland County NY Weather: Sunny, 72°F

Surface Elev	vation: 303.0	0 feet	Test Depth: 19"			
Reading	Water Level (Inches)		Water Level Fall	Time Interval	Rate of Flow	
No.	Start	Finish	(Inches)	(Hours)	(Inches/ Hour)	
1	24	3	21	1	3	
2	24	3	21	1	3	
3	24	4	20	1	4	
4	24	4	20	1	4	

Client: Treetop Development, LLC Test Hole No.: SPP-111/IT-11

Project: Proposed Warehouse Date: 10/21/2021

Location: Suffern, Rockland County NY Weather: Sunny, 72°F

Surface Elev	vation: 30	5.0 feet	Test Depth: 18"		
	Water Lev	vel (Inches)	Water Level Fall	Time Interval	Interval
Reading No.	Start	Finish	(Inches)	(Hours)	Rate of Flow (Inches/ Hour)
1	24	17	7	1	7
2	24	19	5	1	5
3	24	19	5	1	5
4	24	19	5	1	5
			<u> </u>		

Client: Treetop Development, LLC Test Hole No.: SPP-112/IT-12

Project: Proposed Warehouse Date: 10/21/2021 Location: Suffern, Rockland County NY Weather: Sunny, 72°F

ation: 30	6.5 feet	Test Depth: 12"		
Water Lev Start	rel (Inches) Finish	- Water Level Fall (Inches)	Time Interval (Hours)	Rate of Flow (Inches/ Hour)
24	18	6	1	6
24	18	6	1	6
24	19	5	1	5
24	19	5	1	5
	Water Lev Start  24  24  24	Water Level (Inches) Start Finish  24 18  24 18  24 19	Water Level (Inches)           Start         Finish         Water Level Fall (Inches)           24         18         6           24         18         6           24         19         5	Water Level (Inches)         Water Level Fall (Inches)         Time Interval (Hours)           24         18         6         1           24         18         6         1           24         19         5         1

Client: Treetop Development, LLC Test Hole No.: SPP-113/IT-13

Project: Proposed Warehouse Date: 10/21/2021

Location: Suffern, Rockland County NY Weather: Sunny, 72°F

Surface Elev	vation: 30	2.0 feet	Tes		
Reading No.	Water Lev Start	rel (Inches) Finish	Water Level Fall (Inches)	Time Interval (Hours)	Rate of Flow (Inches/ Hour)
1	24	7	17	1	17
2	24	8	16	1	16
3	24	9	15	1	15
4	24	9	15	1	15
	l	l	l		

Client: Treetop Development, LLC Test Hole No.: SPP-114/IT-14

Project: Proposed Warehouse Date: 10/21/2021 Location: Suffern, Rockland County NY Weather: Sunny, 72°F

Surface Elev	vation: 30	4.5 feet		t Depth: 36"	
Reading No.		rel (Inches) Finish	Water Level Fall (Inches)	Time Interval (Hours)	Rate of Flow (Inches/ Hour)
1	24	5	19	1	19
2	24	6	18	1	18
3	24	6	18	1	18
4	24	6	18	1	18
	<u> </u>				

Client: Treetop Development, LLC Test Hole No.: SPP-115/IT-15

Project: Proposed Warehouse Date: 10/22/2021

Location: Suffern, Rockland County NY Weather: Sunny, 72°F

Surface Elev	vation: 30	8.0 feet	Test Depth: 36"		
	Water Level (Inches)		Water Level Fall	Time Interval	
Reading No.	Start	Finish	(Inches)	(Hours)	Rate of Flow (Inches/ Hour)
1	24	9	15	1	15
2	24	9	15	1	15
3	24	9	15	1	15
4	24	9	15	1	15

Client: Treetop Development, LLC Test Hole No.: SPP-116/IT-16

Project: Proposed Warehouse Date: 10/22/2021

Location: Suffern, Rockland County NY Weather: Sunny, 72°F

Project No.: 2803-99-005E Project Manager: F. Van Cleve

Surface Elevation: 310 0 feet Test Denth: 24"

Surface Elev	vation: 31	0.0 feet	Test Depth: 24"		
Reading No.	Water Lev Start	vel (Inches) Finish	- Water Level Fall (Inches)	Time Interval (Hours)	Rate of Flow (Inches/ Hour)
1	24	6	18	1	18
2	24	5	19	1	19
3	24	5	19	1	19
4	24	5	19	1	19
	<u> </u>	l	1		

Client: Treetop Development, LLC Test Hole No.: SPP-117/IT-17

Project: Proposed Warehouse Date: 10/22/2021

Location: Suffern, Rockland County NY Weather: Sunny, 72°F

Project No.: 2803-99-005E Project Manager: F. Van Cleve
Surface Elevation: 310 0 feet Test Denth: 36"

Surface Elevation: 310.0 feet Test Depth: 36"					_
Reading No.	Water Lev Start	vel (Inches) Finish	Water Level Fall (Inches)	Time Interval (Hours)	Rate of Flow (Inches/ Hour)
1	24	18	6	1	6
2	24	18	6	1	6
3	24	19	5	1	5
4	24	19	5	1	5
	l		1		1

Client: Treetop Development, LLC Test Hole No.: SPP-118/IT-18

Project: Proposed Warehouse Date: 10/22/2021

Location: Suffern, Rockland County NY Weather: Sunny, 72°F

Surface Elev	vation: 31	2.0 feet	Tes		
	Water Lev	el (Inches)	Water Level Fall	Time Interval	
Reading No.	Start	Finish	(Inches)	(Hours)	Rate of Flow (Inches/ Hour)
1	24	0	24	1	24
2	24	0	24	1	24
3	24	0	24	1	24
4	24	0	24	1	24
			<u> </u>		

Client: Treetop Development, LLC Test Hole No.: SPP-119/IT-19

Project: Proposed Warehouse Date: 10/25/2021

Location: Suffern, Rockland County NY Weather: Sunny, 72°F

Project No.: 2803-99-005E Project Manager: F. Van Cleve
Surface Elevation: 309.0 feet Test Denth: 12"

Surface Elev	vation: 30	9.0 feet	Tes	Test Depth: 12"			
Reading No.	Water Lev Start	vel (Inches) Finish	Water Level Fall (Inches)	Time Interval (Hours)	Rate of Flow (Inches/ Hour)		
1	24	19	5	1	5		
2	24	19	5	1	5		
3	24	19	5	1	5		
4	24	19	5	1	5		

Client: Treetop Development, LLC Test Hole No.: SPP-120/IT-20

Project: Proposed Warehouse Date: 10/25/2021 Location: Suffern, Rockland County NY Weather: Sunny, 72°F

Surface Elevation: 313.0 feet Test Depth: 36"					
Reading No.	Water Lev Start	vel (Inches) Finish	Water Level Fall (Inches)	Time Interval (Hours)	Rate of Flow (Inches/ Hour)
1	24	12	12	1	12
2	24	13	11	1	11
3	24	14	10	1	10
4	24	14	10	1	10
	l		<u> </u>		<u> </u>

Client: Treetop Development, LLC Test Hole No.: SPP-121/IT-21

Project: Proposed Warehouse Date: 10/25/2021

Location: Suffern, Rockland County NY Weather: Sunny, 72°F

Surface Elev	ration: 31	1.0 feet	Tes	t Depth/Elevation: 36"	
Reading	Water Lev	rel (Inches)	Water Level Fall	Time Interval	Rate of Flow
No.	Start	Finish	(Inches)	(Hours)	(Inches/ Hour)
1	24	15	9	1	15
2	24	15	9	1	15
3	24	15	9	1	15
4	24	15	9	1	15

**Test Hole No.:** SPP-122/IT-22 Client: Treetop Development, LLC

**Project: Proposed Warehouse** Date: 10/22/2021 Weather: Sunny, 72°F

**Location: Suffern, Rockland County NY** 

Surface Elev	vation: 31	0.0 feet	Test Depth: 36"		
Reading No.	Water Lev Start	rel (Inches) Finish	Water Level Fall (Inches)	Time Interval (Hours)	Rate of Flow (Inches/ Hour)
1	24	4	20	1	20
2	24	5	19	1	19
3	24	5	19	1	19
4	24	5	19	1	19
	l	<u> </u>	l		

Client: Treetop Development, LLC Test Hole No.: SPP-123/IT-23

Project: Proposed Warehouse Date: 10/22/2021

Location: Suffern, Rockland County NY Weather: Sunny, 72°F

Surface Elevation: 311.0 feet			Test Depth: 30"			
	Water Level (Inches)		Water Level Fall	Time Interval		
Reading No.	Start	Finish	(Inches)	(Hours)	Rate of Flow (Inches/ Hour)	
1	24	9	15	1	15	
2	24	9	15	1	15	
3	24	9	15	1	15	
4	24	9	15	1	15	
			1		1	

Client: Treetop Development, LLC Test Hole No.: SPP-124/IT-24

Project: Proposed Warehouse Date: 10/21/2021 Location: Suffern, Rockland County NY Weather: Sunny, 72°F

Surface Elev	vation: 30	7.0 feet	Tes	t Depth: 48"	
Reading No.	Water Lev Start	vel (Inches) Finish	Water Level Fall (Inches)	Time Interval (Hours)	Rate of Flow (Inches/ Hour)
1	24	12	12	1	12
2	24	12	12	1	12
3	24	12	12	1	12
4	24	12	12	1	12

Client: Treetop Development, LLC Test Hole No.: SPP-125/IT-25

Project: Proposed Warehouse Date: 10/21/2021 Location: Suffern, Rockland County NY Weather: Sunny, 72°F

Surface Elevation: 307.0 feet			Tes	t Depth: 30"		
	Water Level (Inches)		Water Level Fall	Time Interval	ntorvol	
Reading No.	Start	Finish	(Inches)	(Hours)	Rate of Flow (Inches/ Hour)	
1	24	12	12	1	12	
2	24	12	12	1	12	
3	24	13	11	1	11	
4	24	13	11	1	11	
	l	l				

Client: Treetop Development, LLC Test Hole No.: SPP-126/IT-26

Project: Proposed Warehouse Date: 10/25/2021

Location: Suffern, Rockland County NY Weather: Sunny, 72°F

Project No.: 2803-99-005E Project Manager: F. Van Cleve

Surface Elevation: 317.0 feet Test Depth: 36'

Surface Elevation: 317.0 feet			Test Depth: 36"				
Reading No.	Water Lev Start	vel (Inches) Finish	Water Level Fall (Inches)	Time Interval (Hours)	Rate of Flow (Inches/ Hour)		
1	24	0	24	1	24		
2	24	0	24	1	24		
3	24	0	24	1	24		
4	24	0	24	1	24		
	1	ı			1		

Client: Treetop Development, LLC Test Hole No.: SPP-127/IT-27

Project: Proposed Warehouse Date: 10/25/2021

Location: Suffern, Rockland County NY Weather: Sunny, 72°F

Surface Elev	vation: 31	5.0 feet	Tes	t Depth: 48"	
Reading No.	Water Lev Start	rel (Inches) Finish	Water Level Fall (Inches)	Time Interval (Hours)	Rate of Flow (Inches/ Hour)
1	24	0	24	1	24
2	24	0	24	1	24
3	24	0	24	1	24
4	24	0	24	1	24
	l	l	1		1

Client: Treetop Development, LLC Test Hole No.: SPP-128/IT-28

Project: Proposed Warehouse Date: 10/20/2021

Location: Suffern, Rockland County NY Weather: Sunny, 72°F

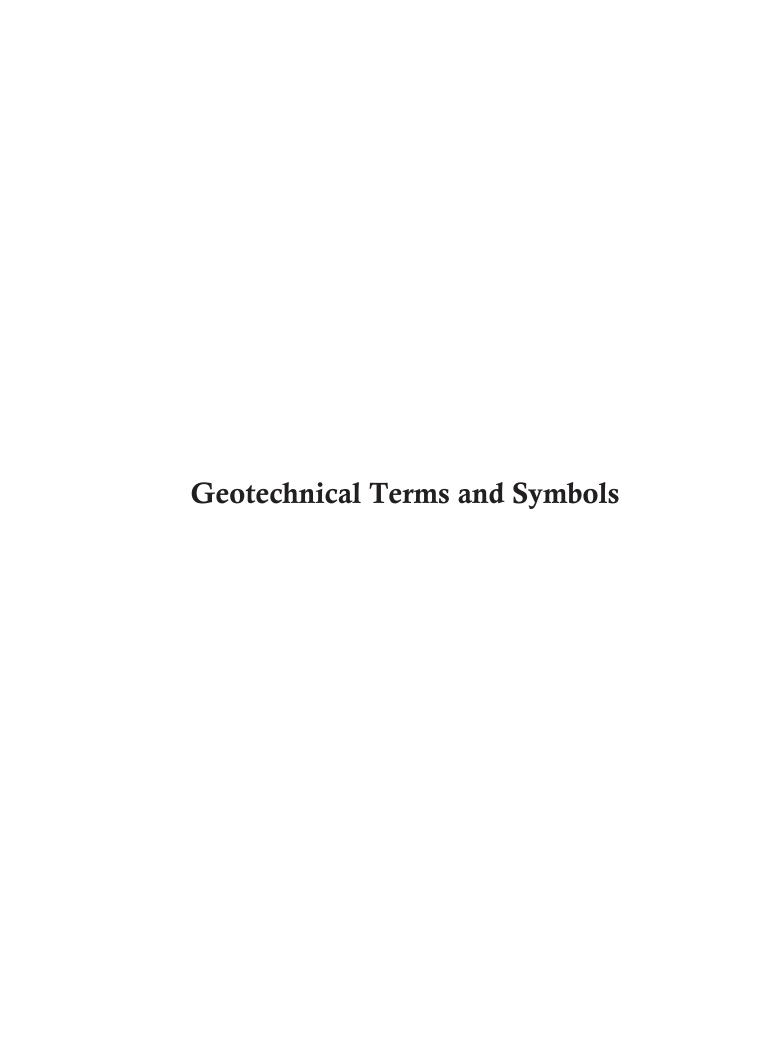
Surface Elevation: 312.5 feet			Tes		
	Water Level (Inches)		Water Level Fall	Time Interval	
Reading No.	Start	Finish	(Inches)	(Hours)	Rate of Flow (Inches/ Hour)
1	24	0	24	1	24
2	24	0	24	1	24
3	24	0	24	1	24
4	24	0	24	1	24
			<u> </u>	<u> </u>	

Client: Treetop Development, LLC Test Hole No.: SPP-129/IT-29

Project: Proposed Warehouse Date: 10/20/2021

Location: Suffern, Rockland County NY Weather: Sunny, 72°F

Surface Elevation: 308.0 feet Test Depth: 36"					
Water Level (Inches)		Water Level Fall	Time Interval		
Reading No.	Start	Finish	(Inches)	(Hours)	Rate of Flow (Inches/ Hour)
1	24	0	24	1	24
2	24	0	24	1	24
3	24	0	24	1	24
4	24	0	24	1	24
	<u> </u>	<u> </u>			I





245 Main Street; Suite 110 Chester, NJ 07930 908-879-9229; Fax 908-879-0222

#### GEOTECHNICAL TERMS AND SYMBOLS

#### SAMPLE IDENTIFICATION

The Unified Soil Classification System is used to identify the soil unless otherwise noted.

#### SOIL PROPERTY SYMBOLS

N: Standard Penetration Value: Blows per ft. or a 140 lb. hammer falling 30" on a 2" O.D. split-spoon.

Qu: Unconfined compressive strength, TSF.

Qp: Penetrometer value, unconfined compressive strength, TSF.

Mc: Moisture content, %
LL: Liquid limit, %
PI: Plasiticity index, %
δd: Natural dry density, PCF.

▼: Apparent groundwater level at time noted after completion of boring.

\_

#### DRILLING AND SAMPLING SYMBOLS

NE: Not Encountered (Groundwater was not encountered) SS: Split-Spoon – 13/8" I.D., 2" O.D., except where noted

ST: Shelby Tube -3" O.D., except where noted

AU: Auger Sample
OB: Diamond Bit
CB: Carbide Bit
WS: Washed Sample

#### RELATIVE DENSITY AND CONSISTENCY CLASSIFICATION

#### Term (Non-Cohesive Soils) Standard Penetration Resistance 0-4Very Loose Loose 4-10 10-30 Medium Dense Dense 30-50 Very Dense Over 50 Term (Cohesive Soils) Qu (TSF) Very Soft 0 - 0.25Soft 0.25-0.50 Firm (Medium) 0.50 - 1.001.00-2.00 Stiff Very Stiff 2.00-4.00 Hard 4.00 +

#### PARTICLE SIZE

Boulders	8 in. +	Coarse Sand	5mm-0.6mm	Silt	0.074mm-0.005mm
Cobbles	8  in. - 3  in.	Medium Sand	0.6mm-0.2mm	Clay	- 0.005mm
Gravel	3 in. – 5mm	Fine Sand	0.2 mm - 0.074 mm		



# **UNIFIED SOIL CLASSIFICATION SYSTEM - ASTM D2488**

MAJOR DIVISION			GROUP SYMBOL	LETTER SYMBOL	GROUP NAME
		GRAVEL WITH	<b>CAC</b>	GW	Well-graded GRAVEL
		* 5% FINES	0000	GP	Poorly graded GRAVEL
	GRAVEL AND GRAVELLY			GW-GM	Well-graded GRAVEL with silt
	SOILS MORE THAN 50% OF	GRAVEL WITH BETWEEN 5%		GW-GC	Well-graded GRAVEL with clay
	COARSE FRACTION	AND 15% FINES		GP-GM	Poorly graded GRAVEL with silt
	RETAINED ON NO. 4 SIEVE		0	GP-GC	Poorty graded GRAVEL with clay
COARSE		GRAVEL WITH	0000	GM	Silty GRAVEL
GRAINED SOILS		≥ 15% FINES		GC	Clayey GRAVEL
CONTAINS MORE THAN 50% FINES	SAND AND SANDY SOILS MORE THAN 50% OF COARSE FRACTION PASSING ON NO. 4 SIEVE	SAND WITH		sw	Well-graded SAND
		* 5% FINES		SP	Poorty graded SAND
				SW-SM	Well-graded SAND with silt
		SAND WITH BETWEEN 5% AND 15% FINES		SW-SC	Well-graded SAND with clay
				SP-SM	Poorly graded SAND with silt
				SP-SC	Poorly graded SAND with clay
		SAND WITH		SM	Silty SAND
# DO		≥ 15% FINES		sc	Clayey SAND
				ML	Inorganic SILT with low plasticity
FINE		LIQUID LIMIT LESS THAN 50		CL	Lean inorganic CLAY with low plasticity
GRAINED SOILS	SILT AND	,		OL	Organic SILT with low plasticity
CONTAINS MORE THAN 50% FINES	CLAY	LIQUID LIMIT		МН	Elastic inorganic SILT with moderate to high plasticity
3070111123		GREATER THAN 50		СН	Fat inorganic CLAY with moderate to high plasticity
		111/11/100		ОН	Organic SILT or CLAY with moderate to high plasticity
H	GHLY ORGANIC SO	ILS	77 77 77 77 77 77 77	PT	PEAT soils with high organic contents

#### NOTES:

- Sample descriptions are based on visual field and laboratory observations using classification methods of ASTM D2488. Where laboratory data are available, classifications are in accordance with ASTM D2487.
- 2) Solid lines between soil descriptions indicate change in interpreted geologic unit. Dashed lines indicate stratigraphic change within the unit.
- 3) Fines are material passing the U.S. Std. #200 Sieve.